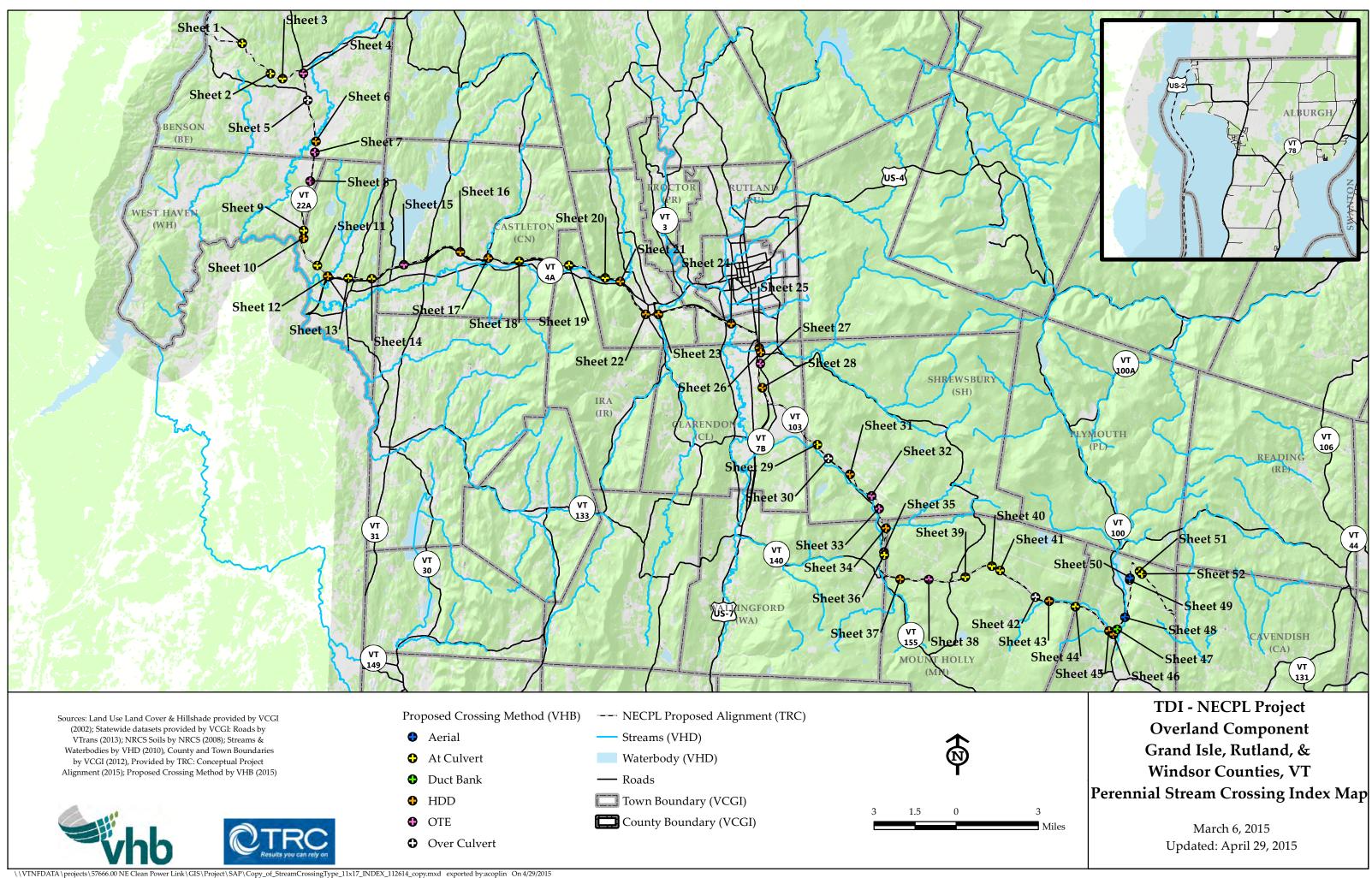
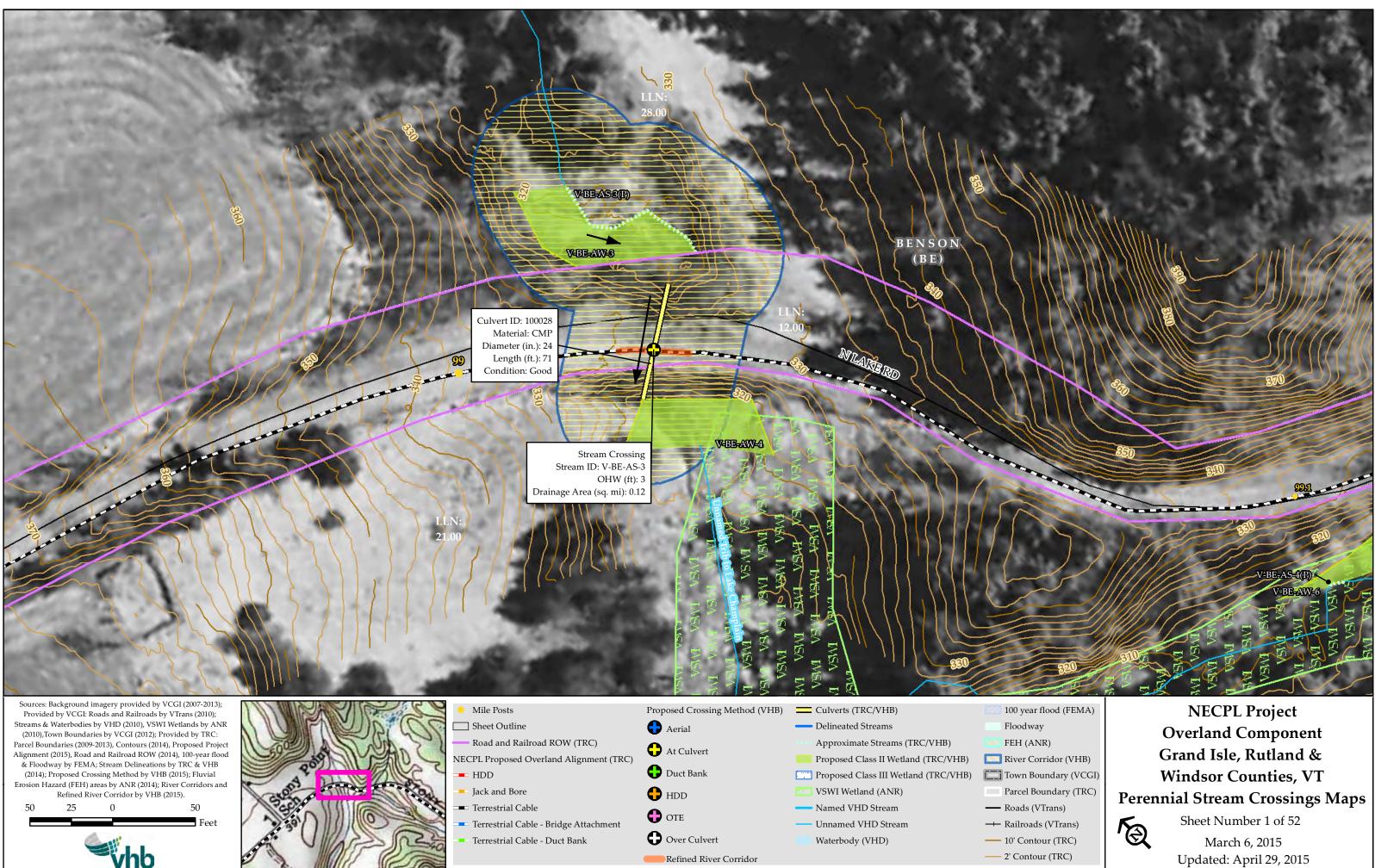
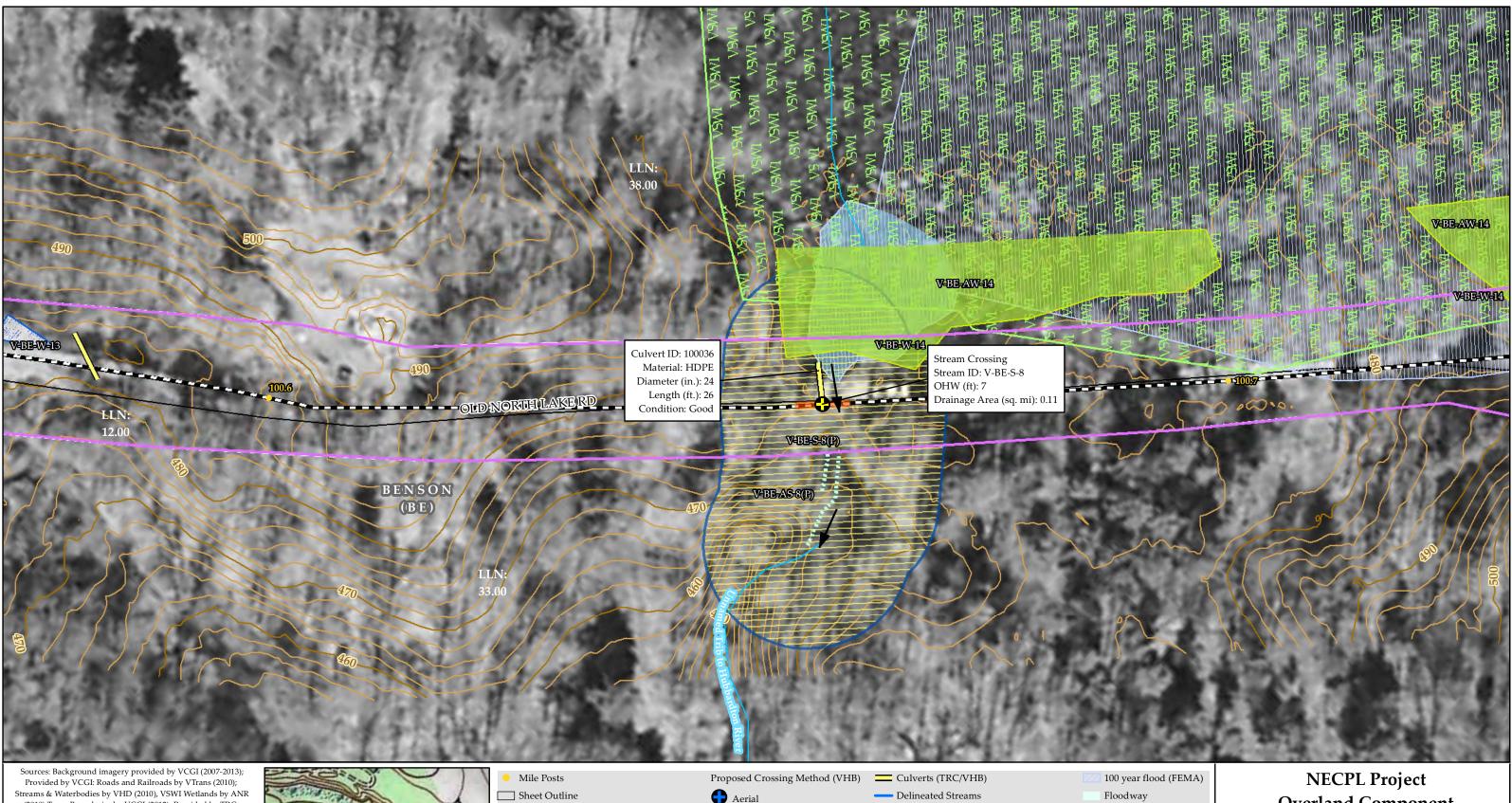
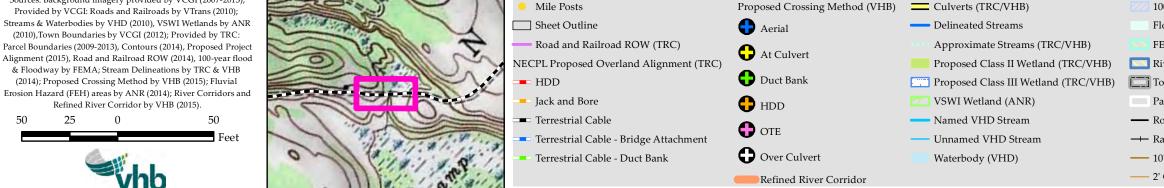
APPENDIX 1



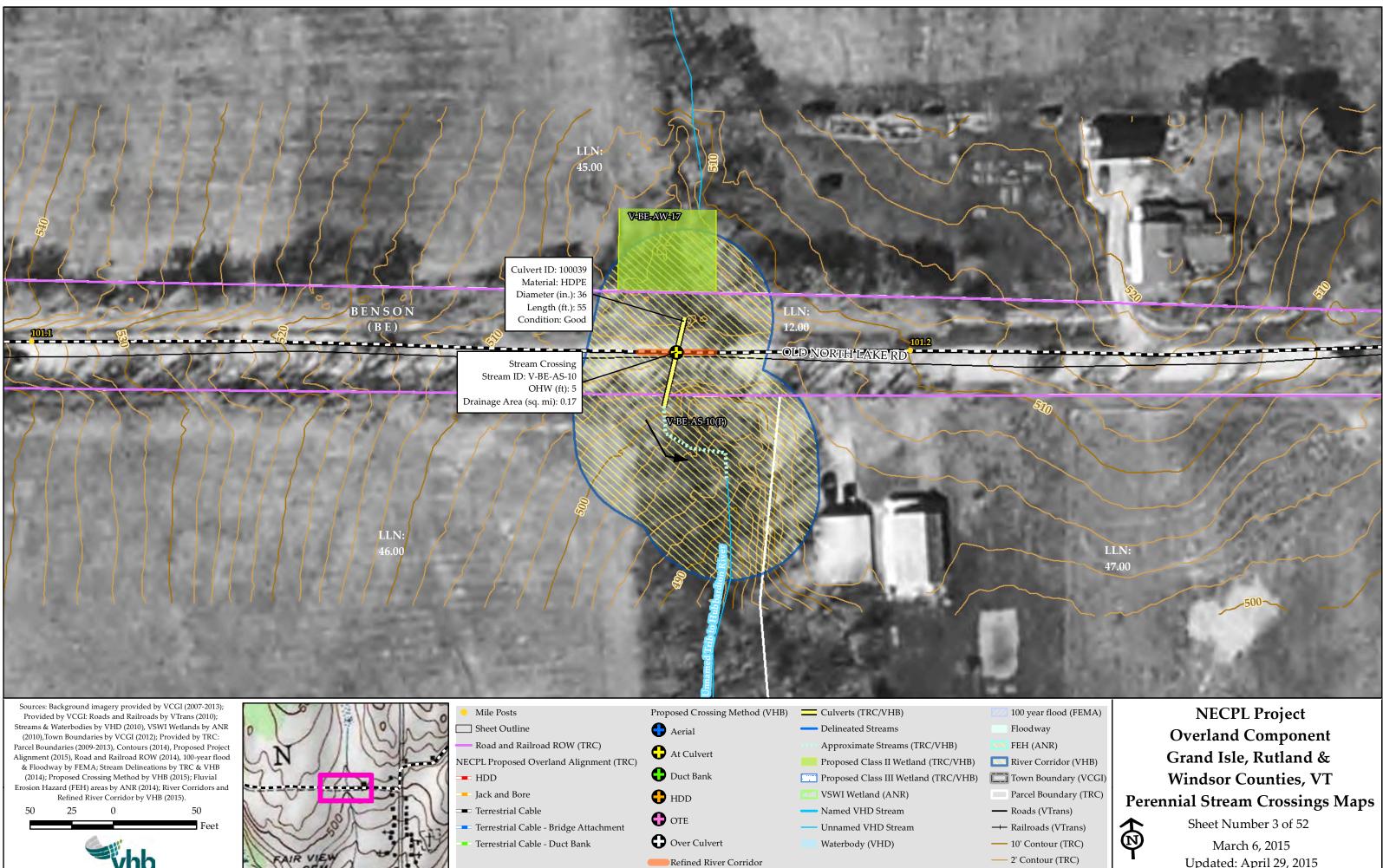


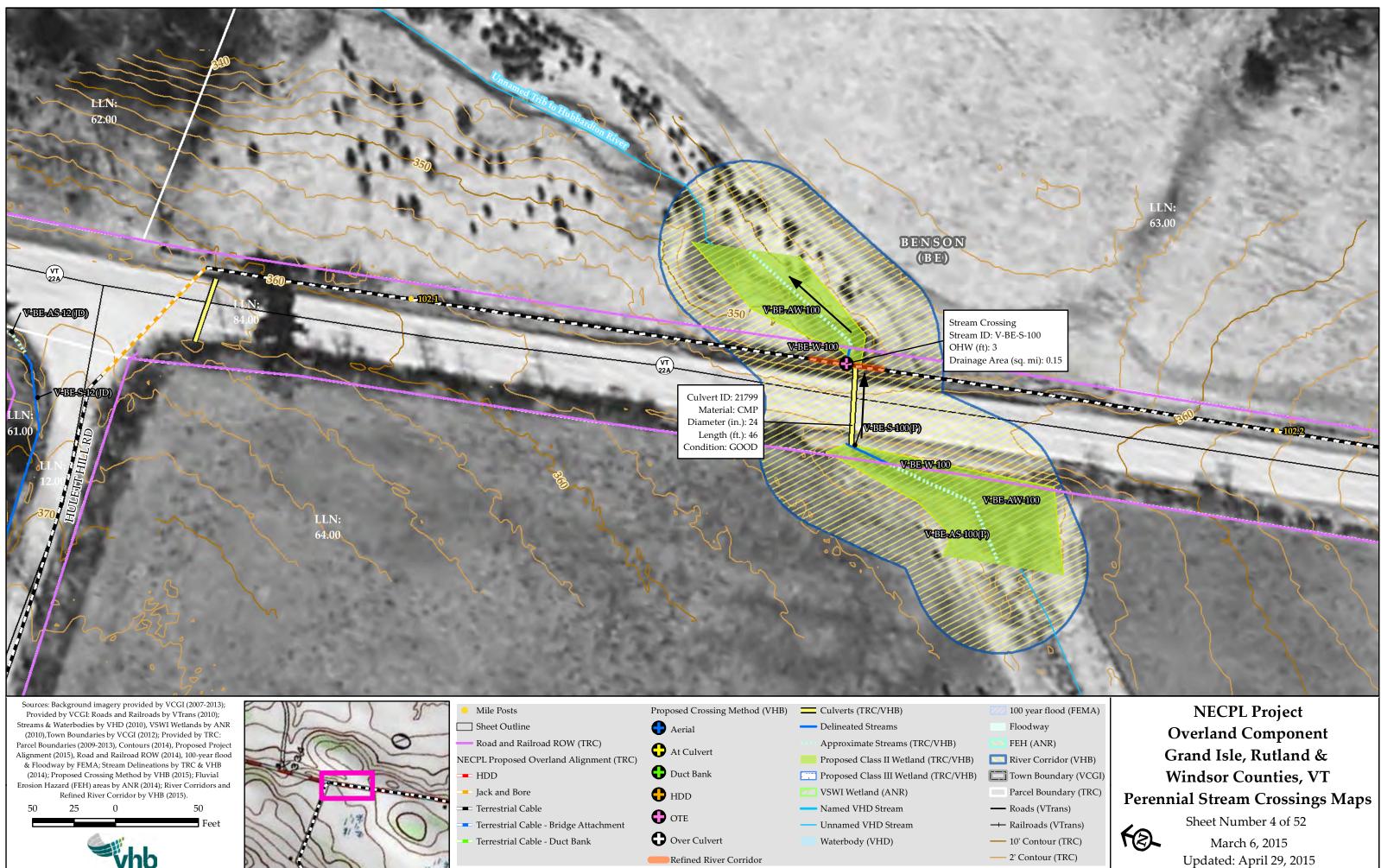


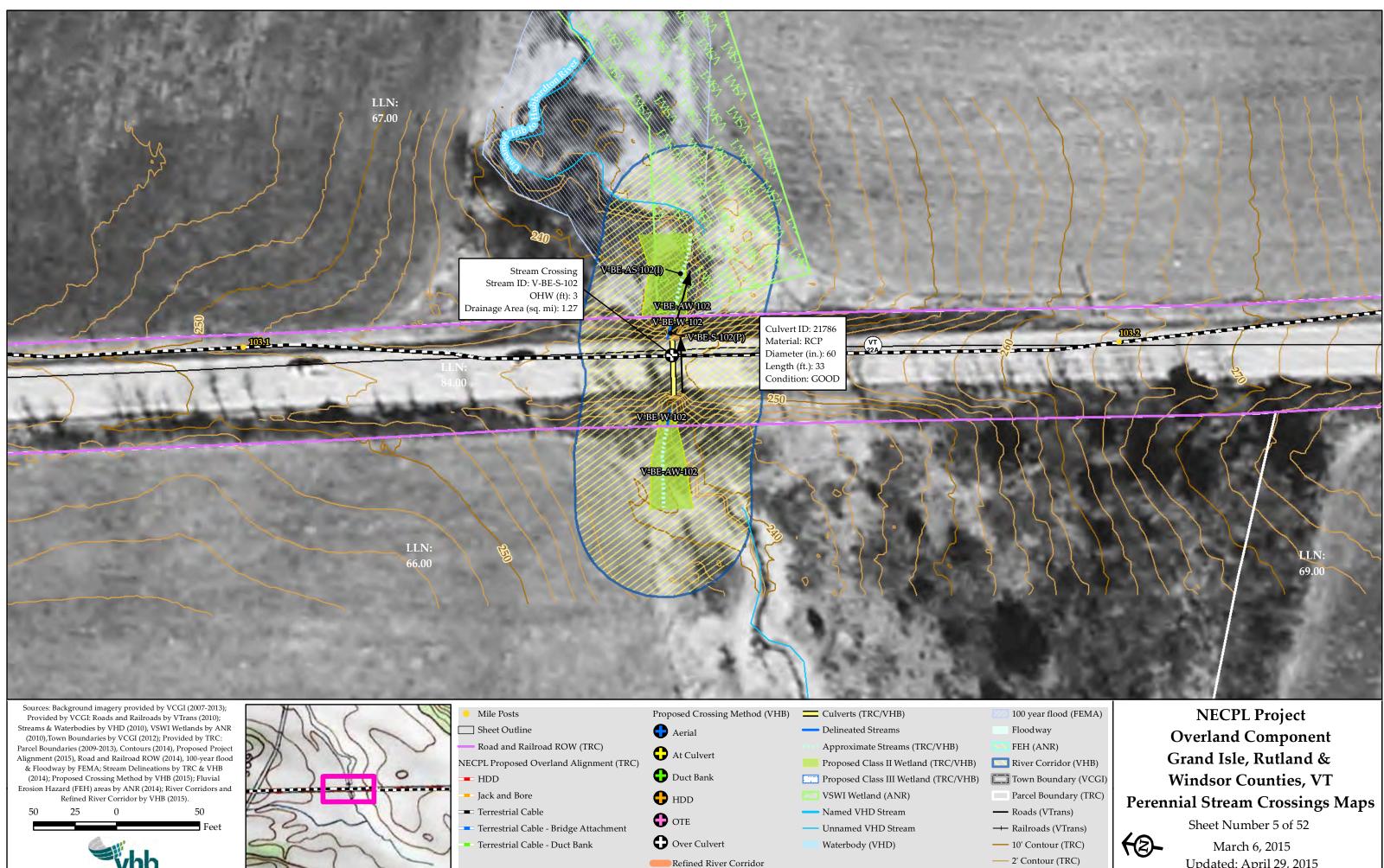


100 year flood (FEMA)
Floodway
FEH (ANR)
River Corridor (VHB)
Town Boundary (VCGI)
Parcel Boundary (TRC)
Roads (VTrans)
Railroads (VTrans)
10' Contour (TRC)
2' Contour (TRC)

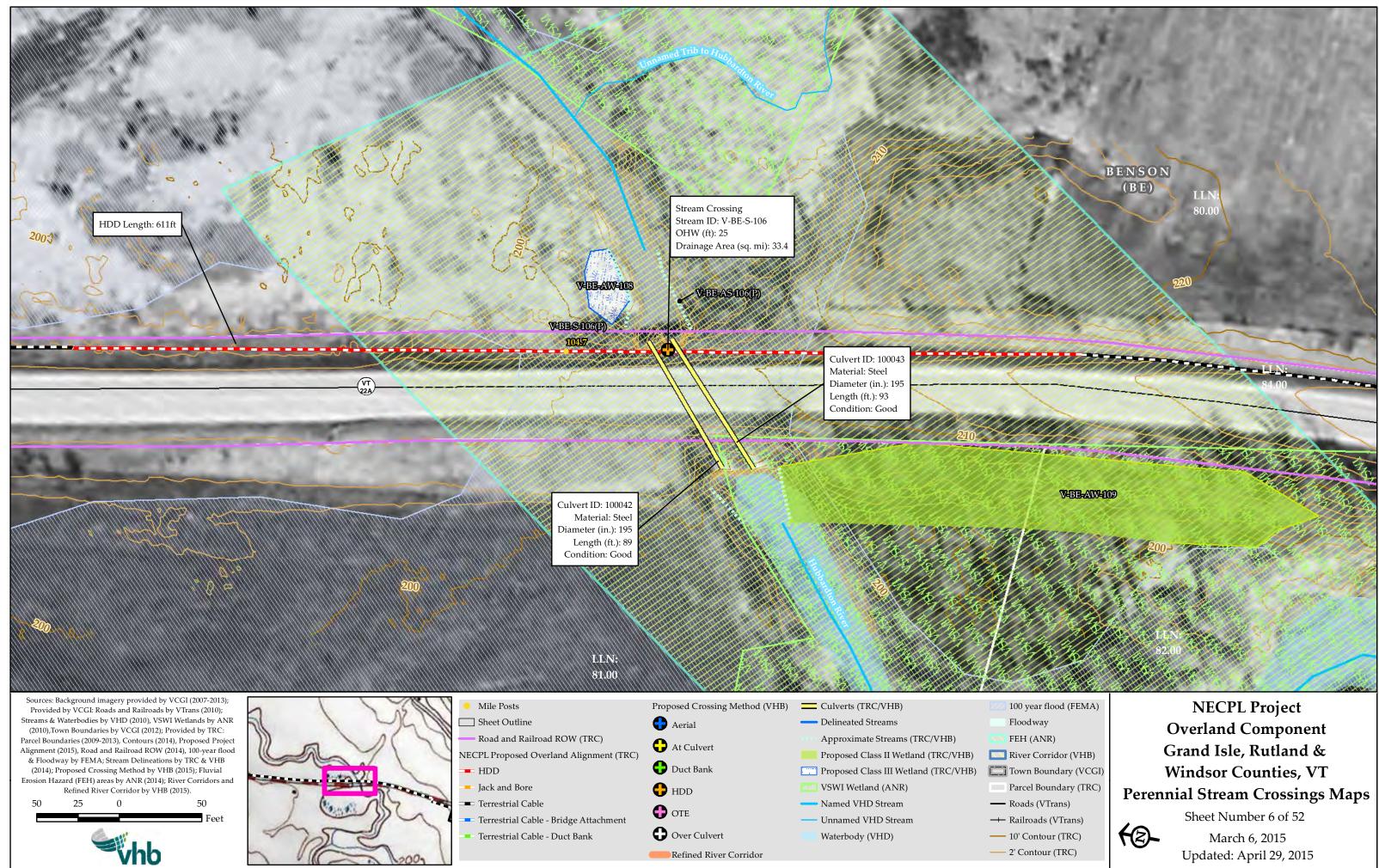
NECPL Project Overland Component Grand Isle, Rutland & Windsor Counties, VT Perennial Stream Crossings Maps Sheet Number 2 of 52 March 6, 2015 Updated: April 29, 2015

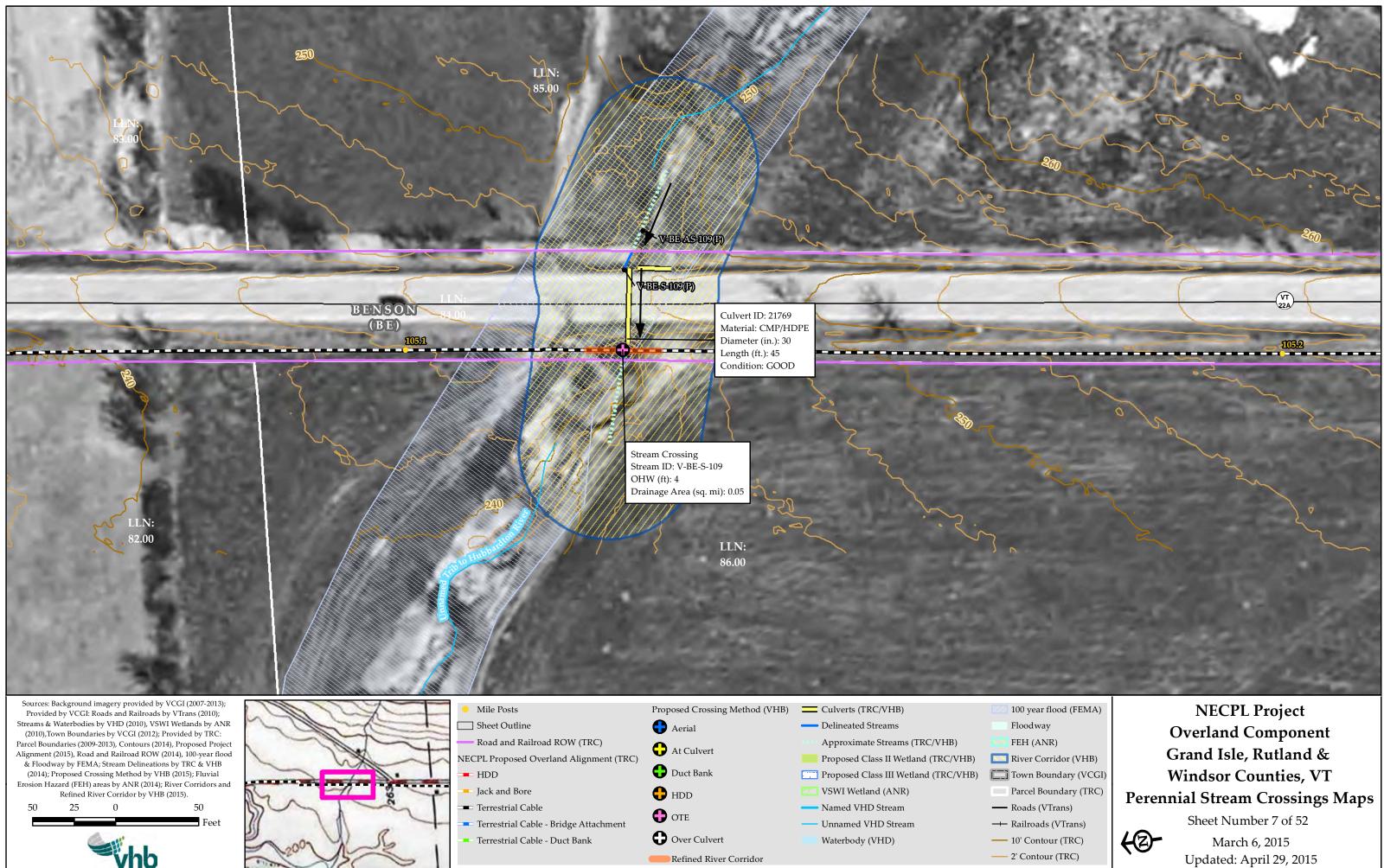


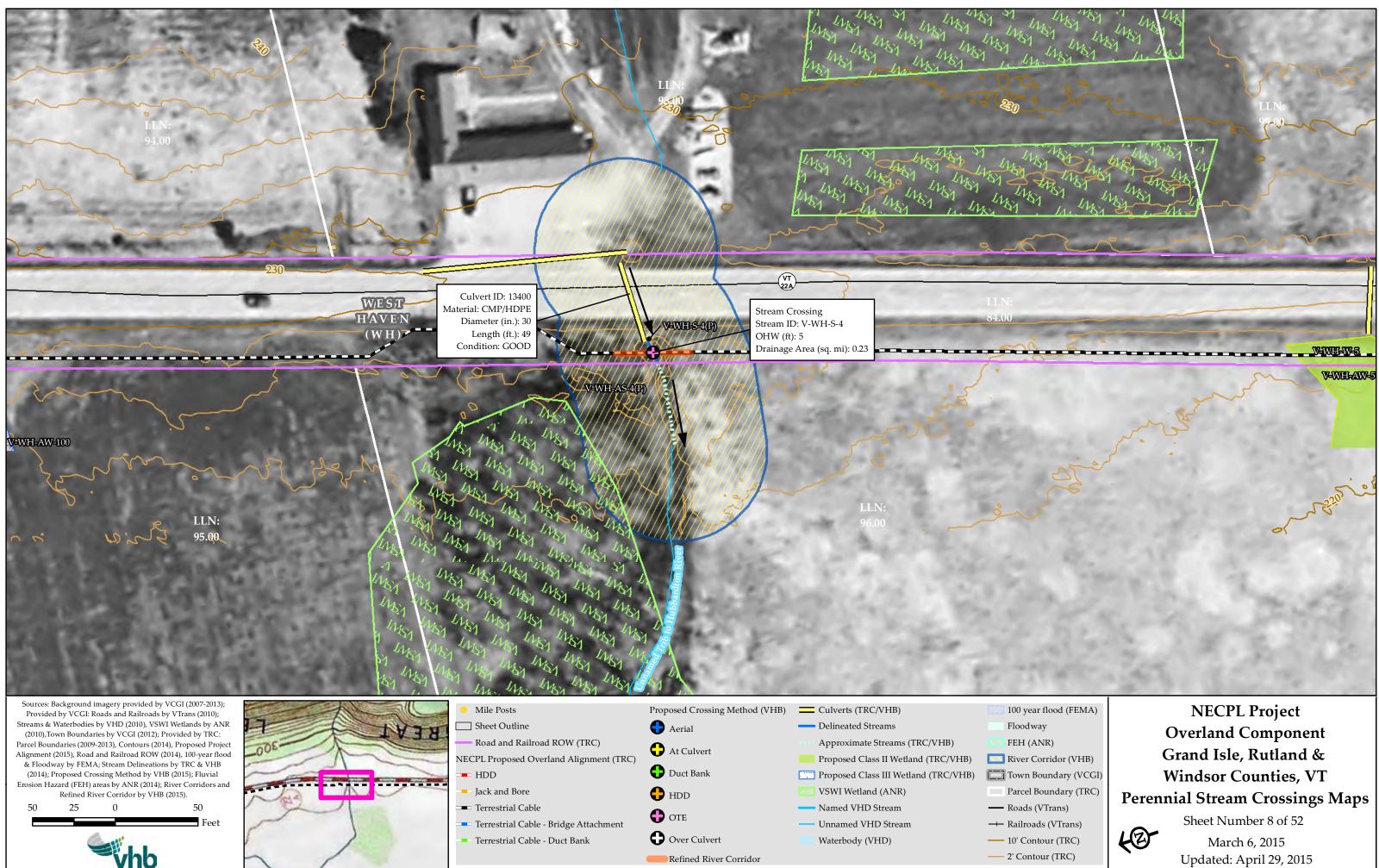


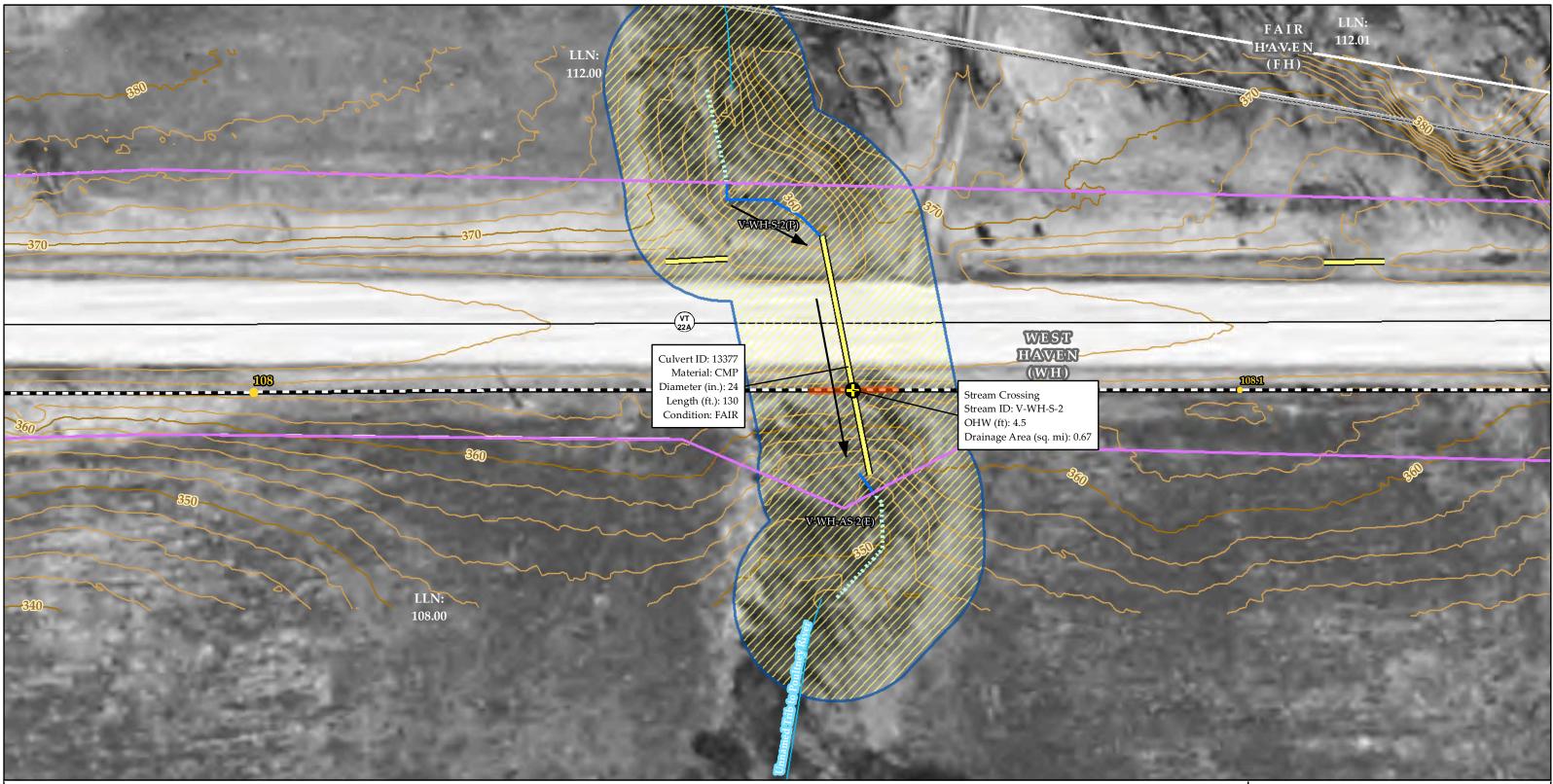


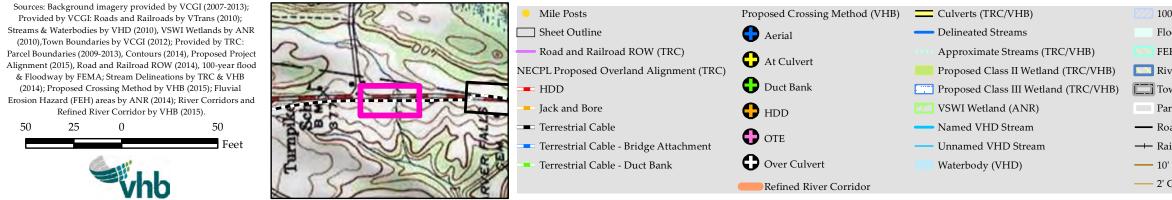
- 2' Contour (TRC)











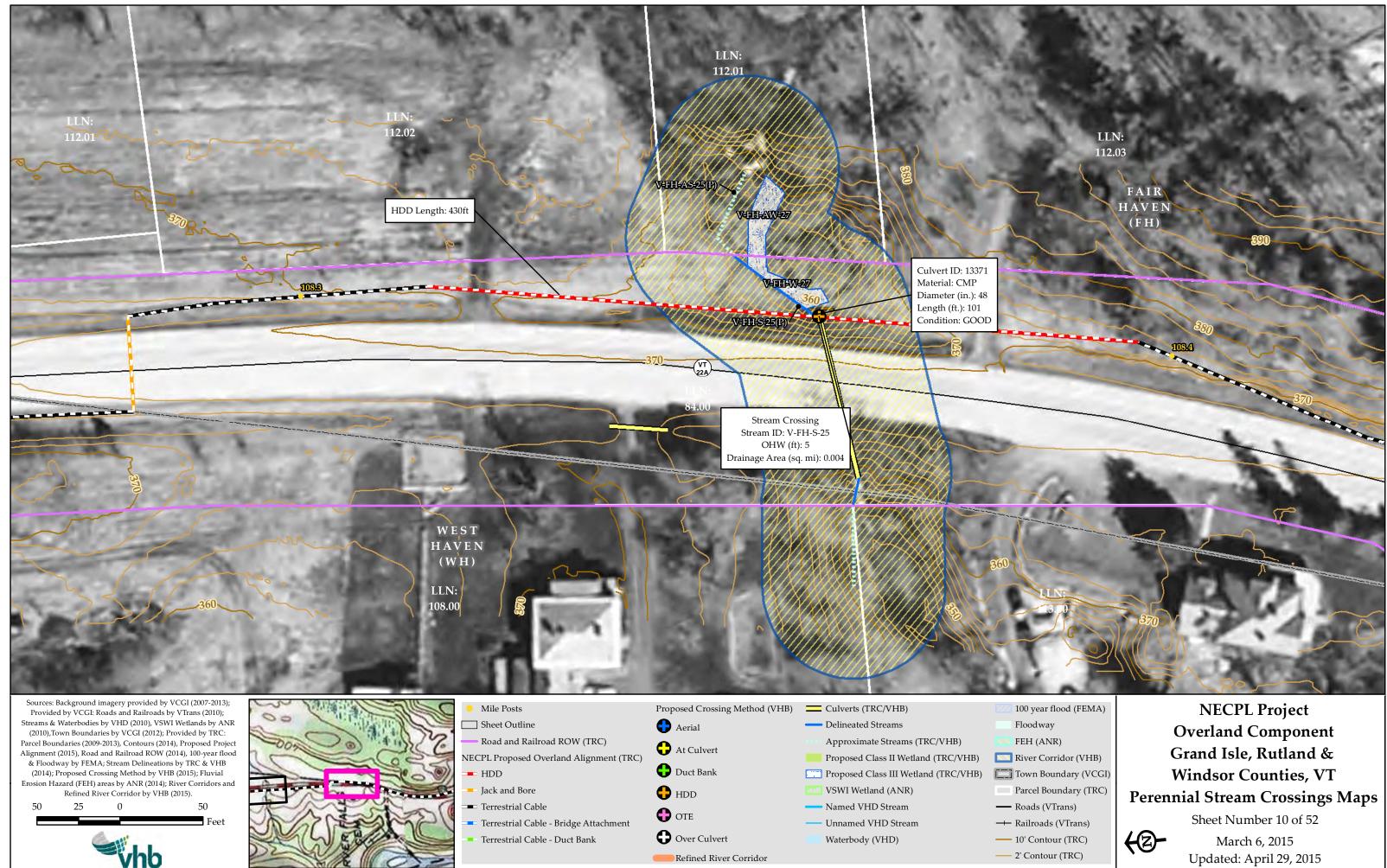
\\VTNFDATA\projects\57666.00 NE Clean Power Link\GIS\Project\SAP\StreamCrossing_FieldMaps_11x17_50ftscale_030515.mxd exported by:acoplin On 4/29/2015

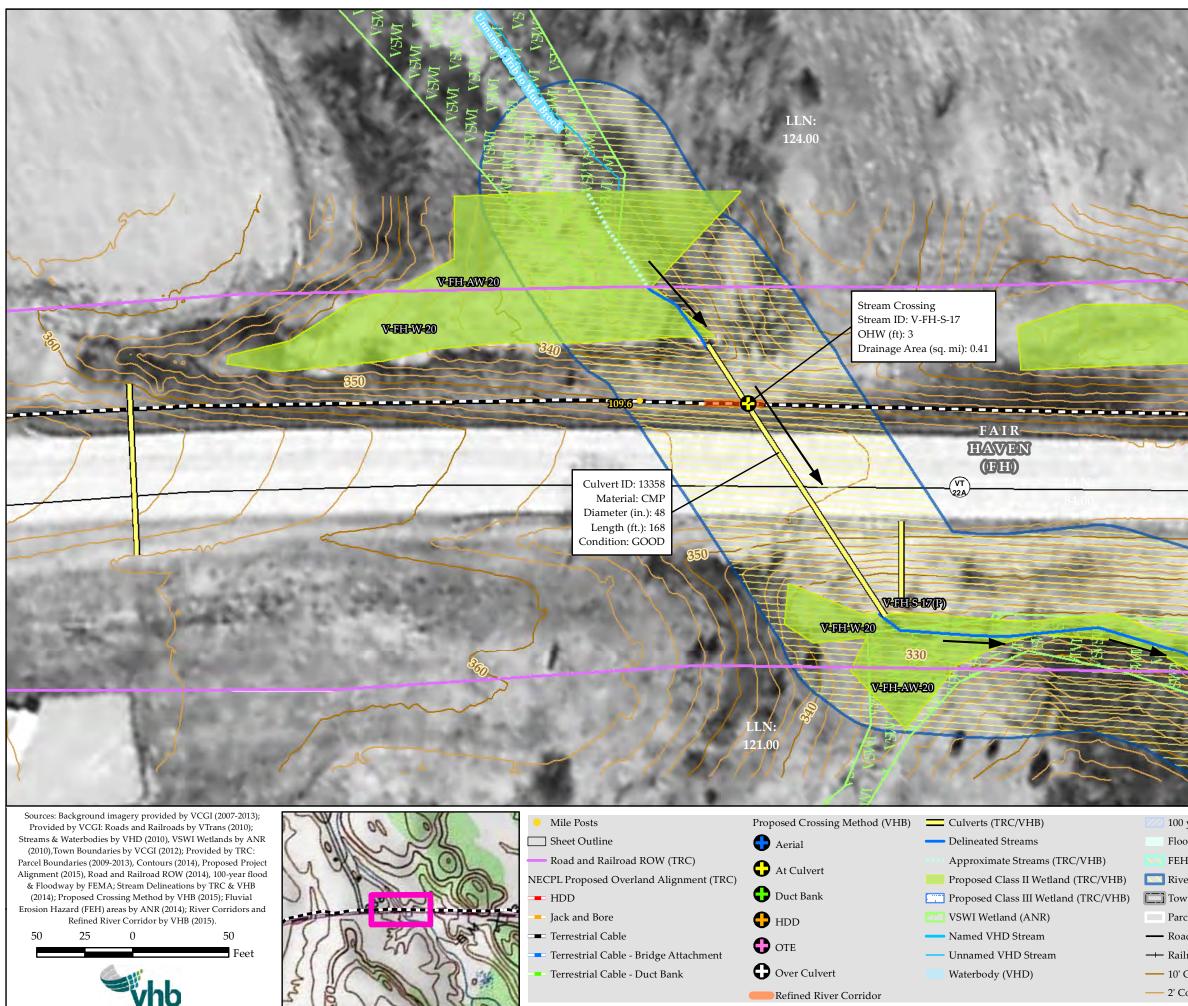
100 year flood (FEMA)
Floodway
FEH (ANR)
River Corridor (VHB)
Town Boundary (VCGI)
Parcel Boundary (TRC)
Roads (VTrans)
Railroads (VTrans)
10' Contour (TRC)
2' Contour (TRC)

(2)-

NECPL Project Overland Component Grand Isle, Rutland & Windsor Counties, VT Perennial Stream Crossings Maps Sheet Number 9 of 52

> March 6, 2015 Updated: April 29, 2015





\\VTNFDATA\projects\57666.00 NE Clean Power Link\GIS\Project\SAP\StreamCrossing_FieldMaps_11x17_50ftscale_030515.mxd exported by:acoplin On 4/29/2015



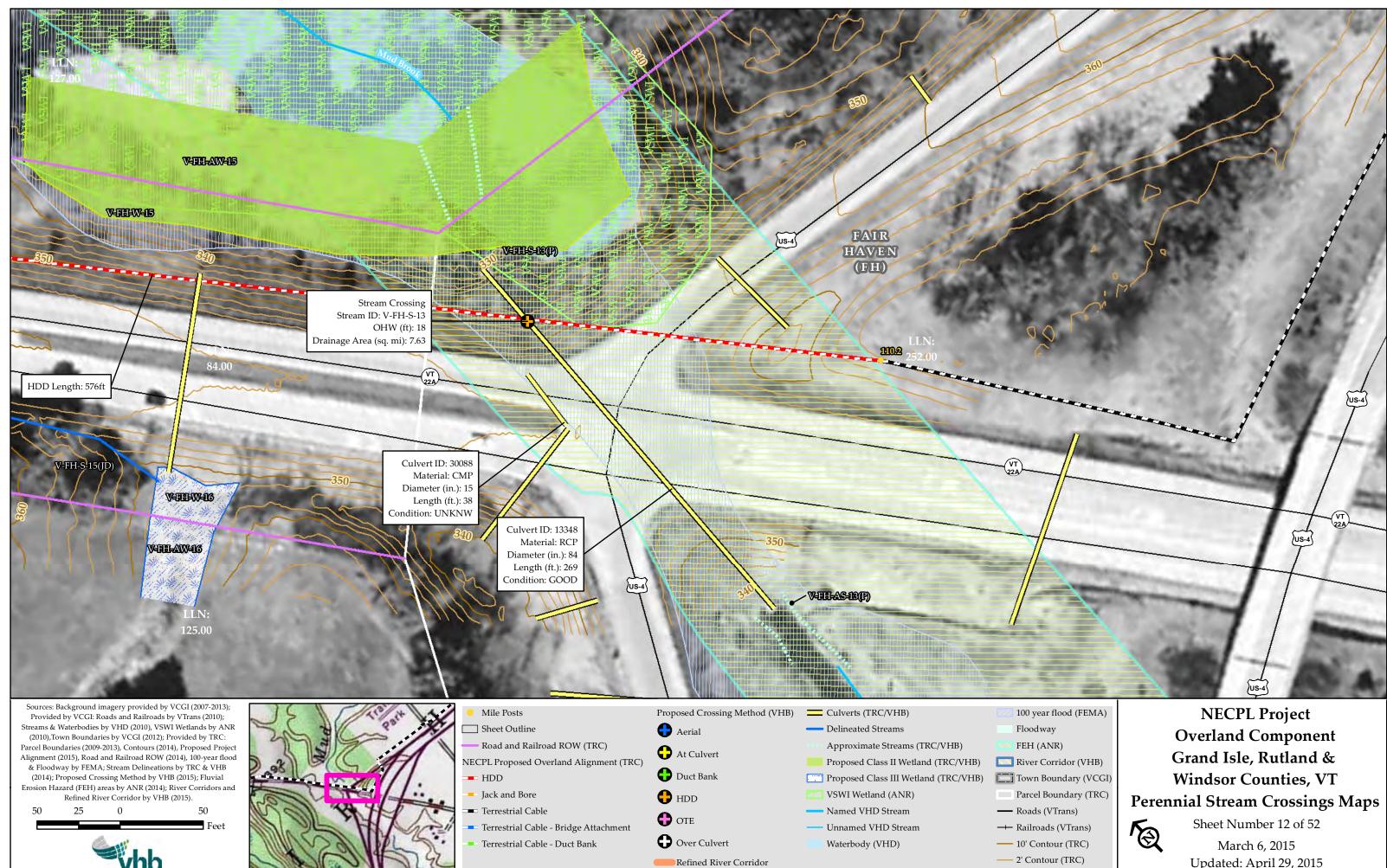
100 year flood (FEMA)
Floodway
FEH (ANR)
River Corridor (VHB)
Town Boundary (VCGI)
Parcel Boundary (TRC)
Roads (VTrans)
Railroads (VTrans)
10' Contour (TRC)
2' Contour (TRC)

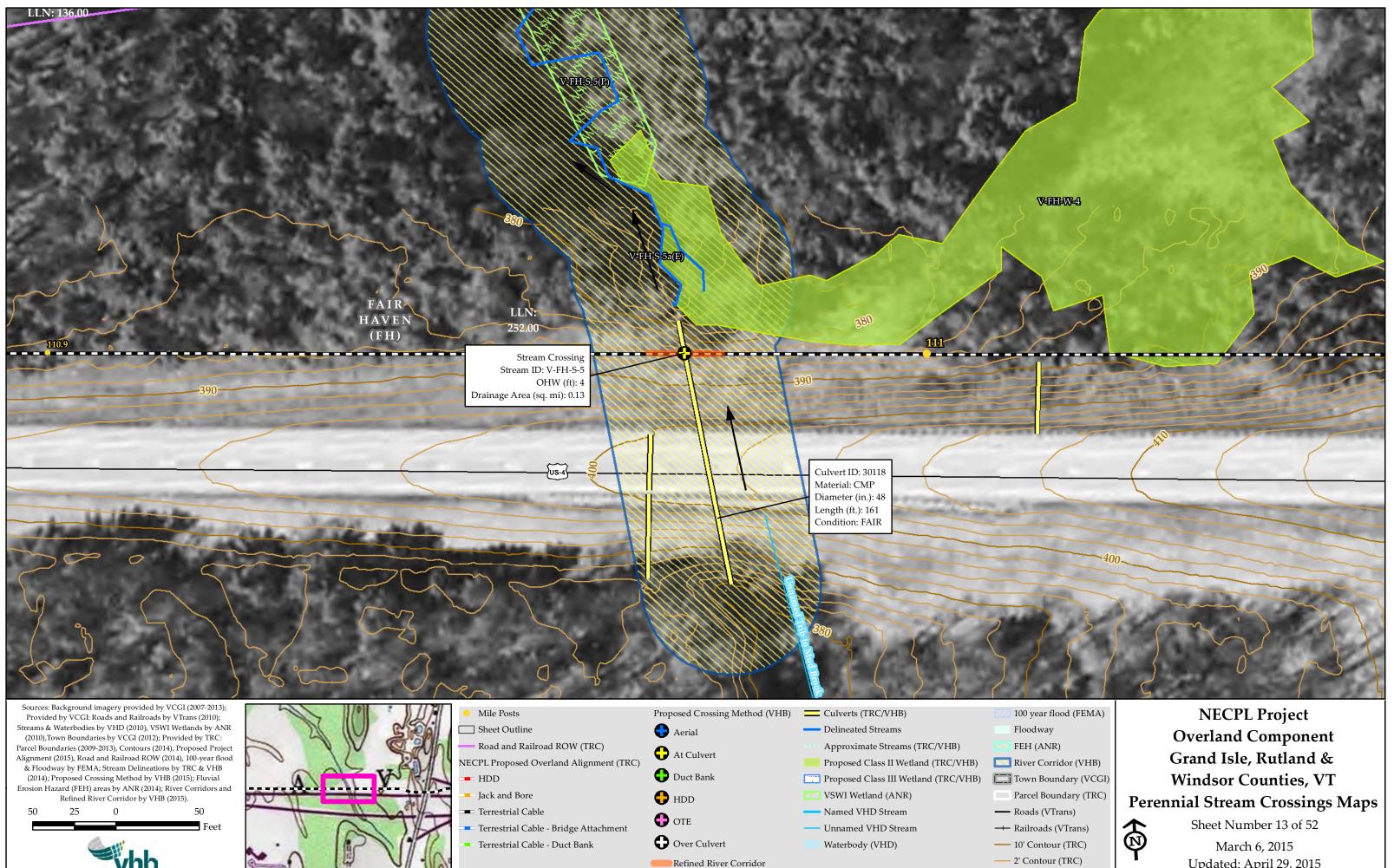
VARTELAWAIO

NECPL Project Overland Component Grand Isle, Rutland & Windsor Counties, VT Perennial Stream Crossings Maps Sheet Number 11 of 52 March 6, 2015 Updated: April 29, 2015

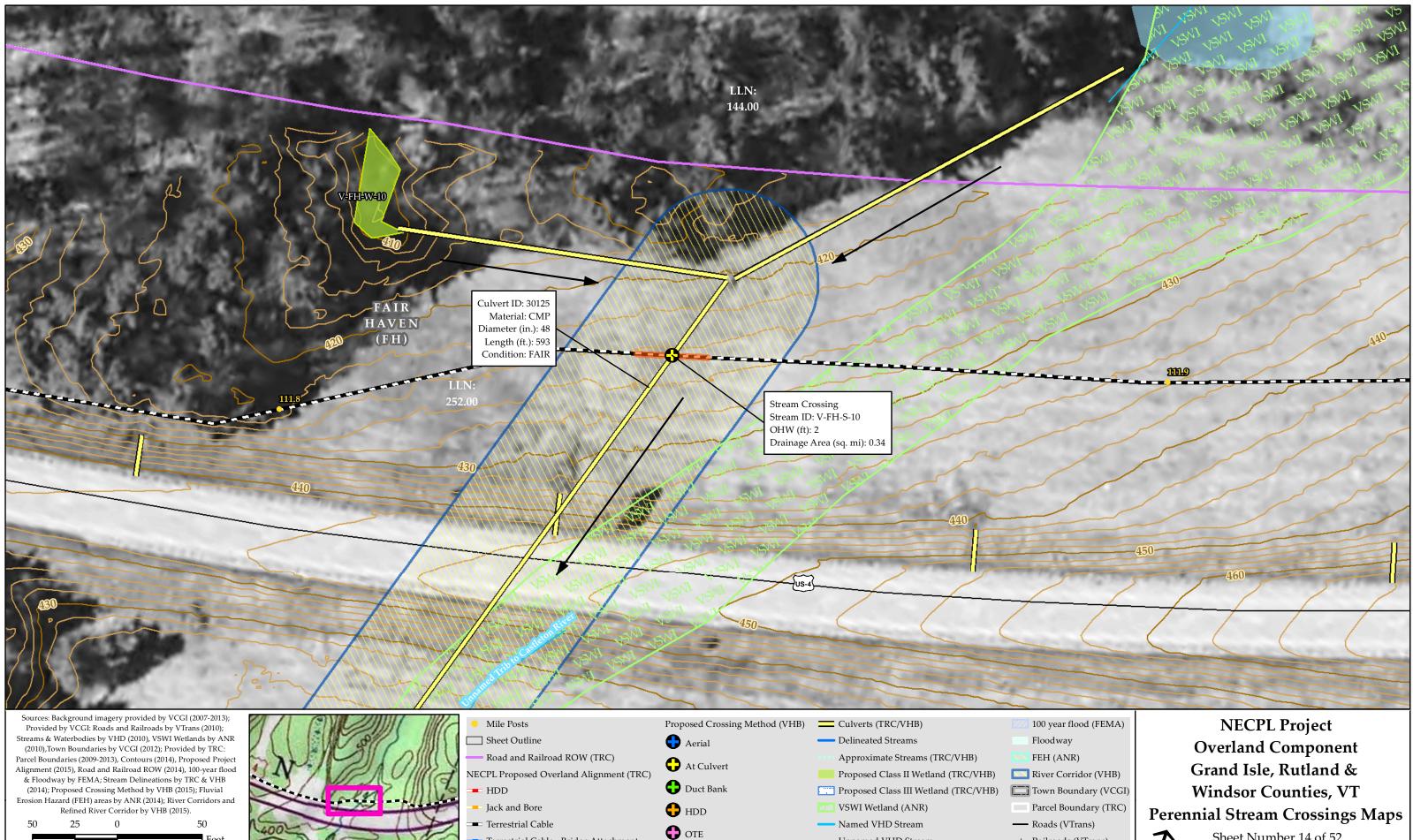
-FH-AS-17(1

V-FEL-AW-20





- 2' Contour (TRC)



Over Culvert

Refined River Corridor

Terrestrial Cable - Bridge Attachment

Terrestrial Cable - Duct Bank

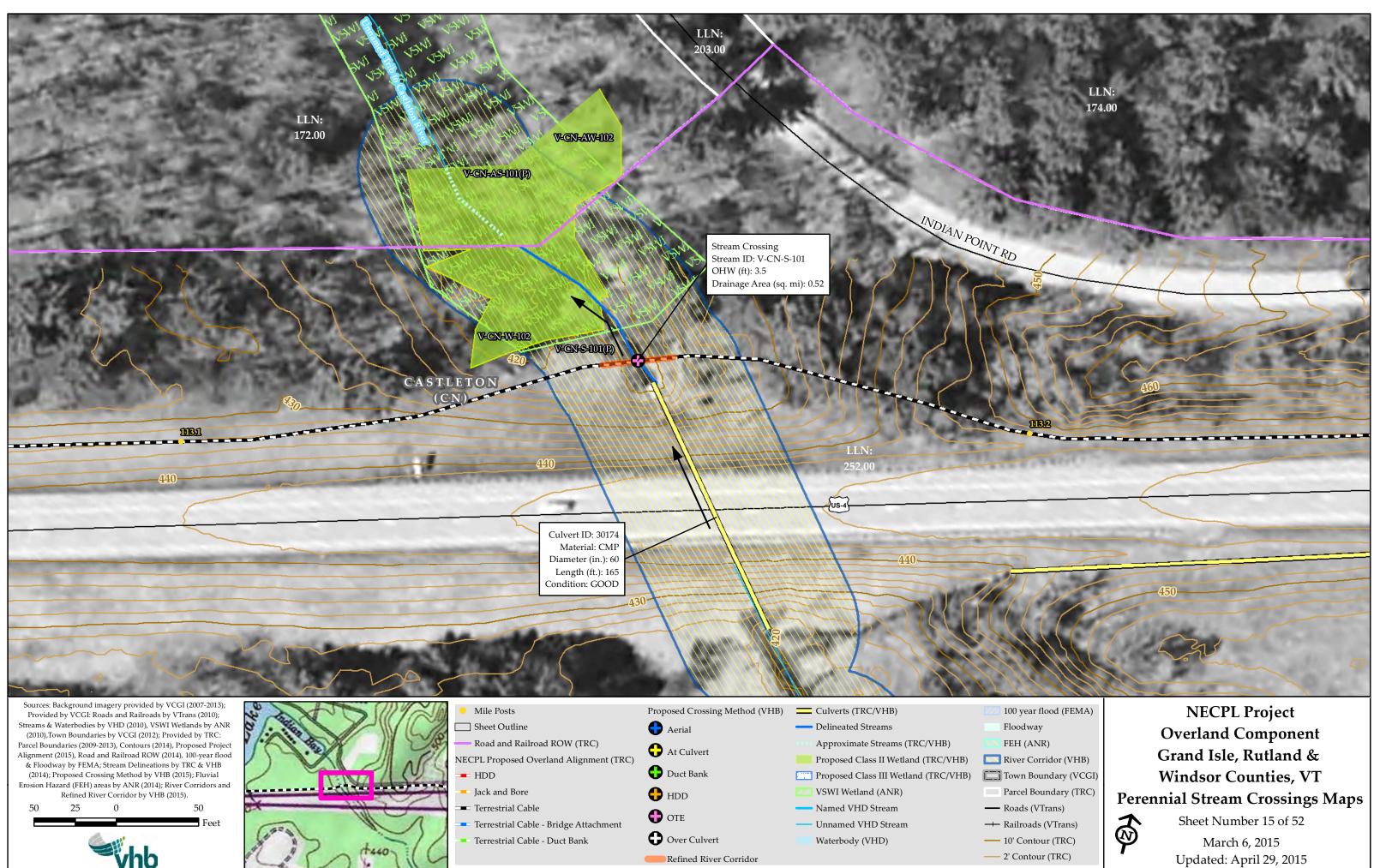
\\VTNFDATA\projects\57666.00 NE Clean Power Link\GIS\Project\SAP\StreamCrossing_FieldMaps_11x17_50ftscale_030515.mxd exported by:acoplin On 4/29/2015

- 10' Contour (TRC) — 2' Contour (TRC)

Unnamed VHD Stream

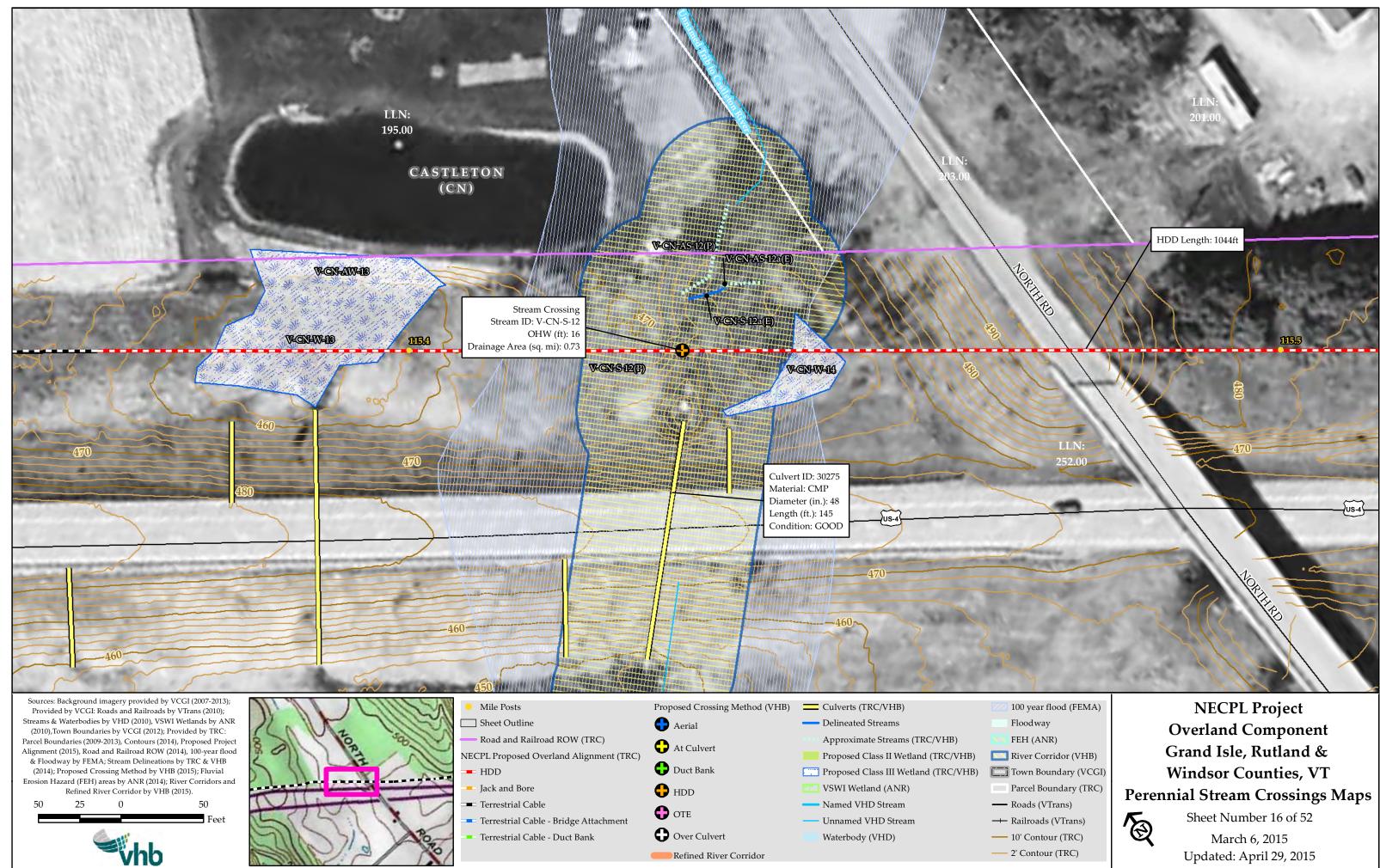
Waterbody (VHD)

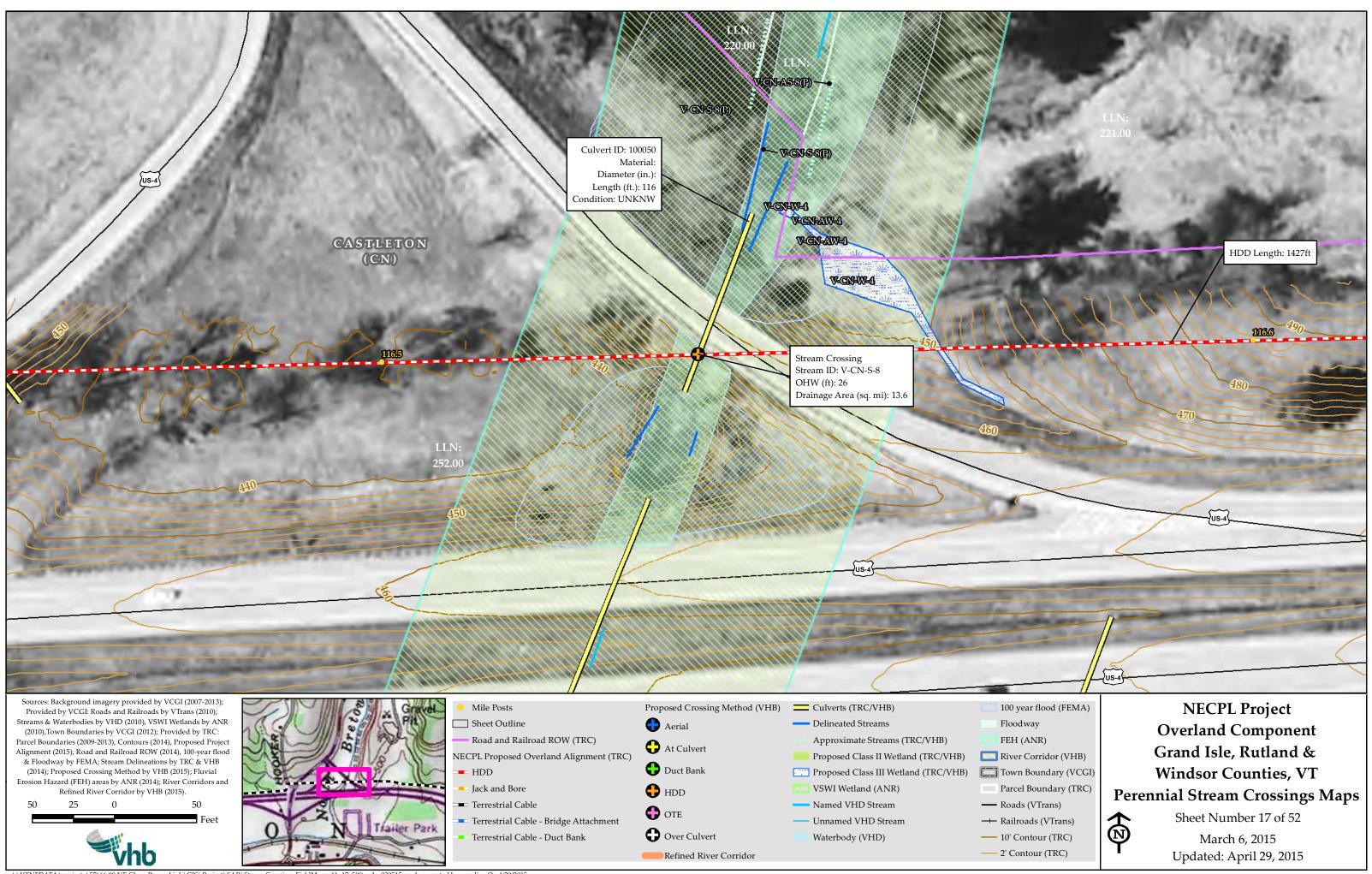
B Sheet Number 14 of 52 March 6, 2015 Updated: April 29, 2015

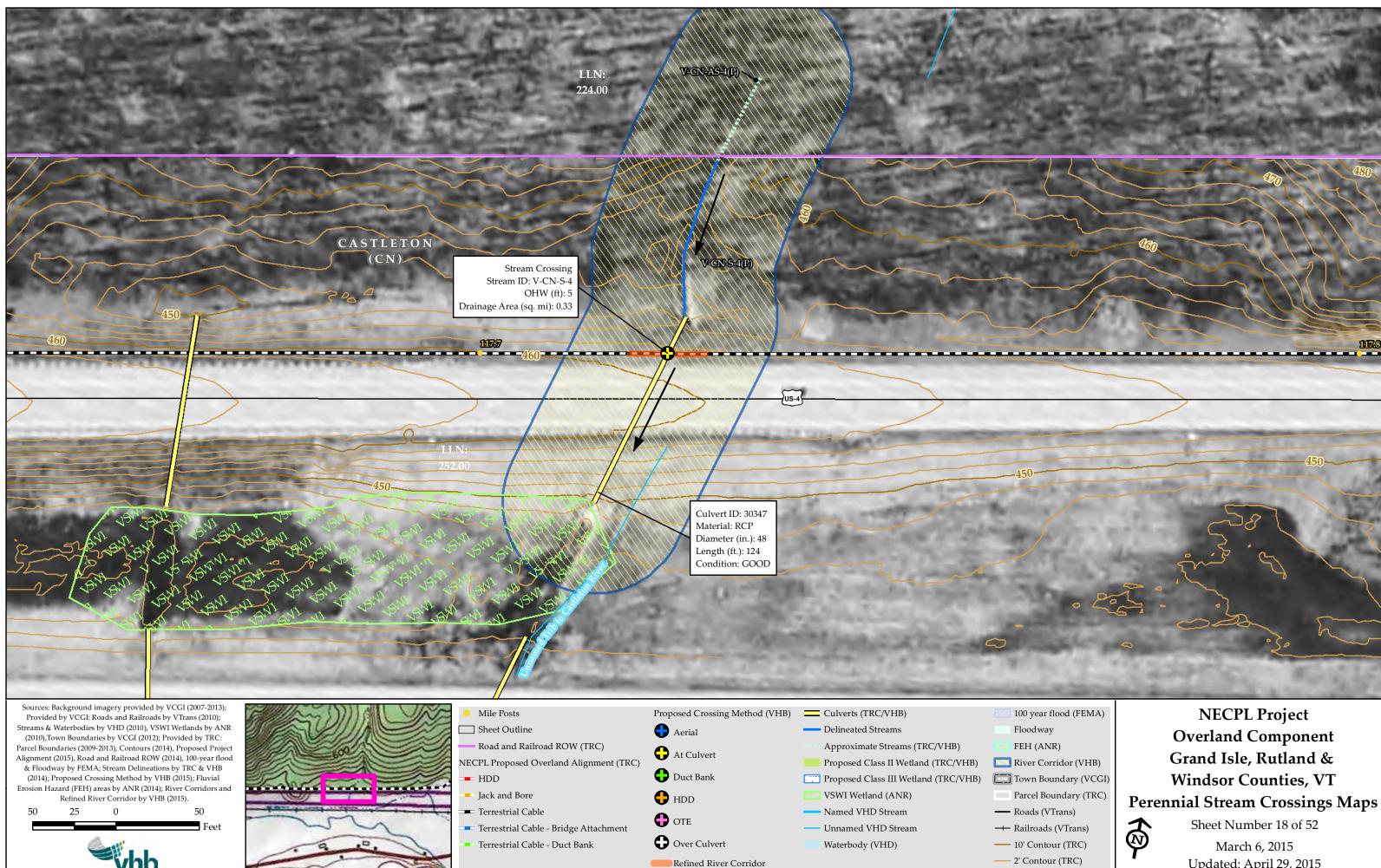




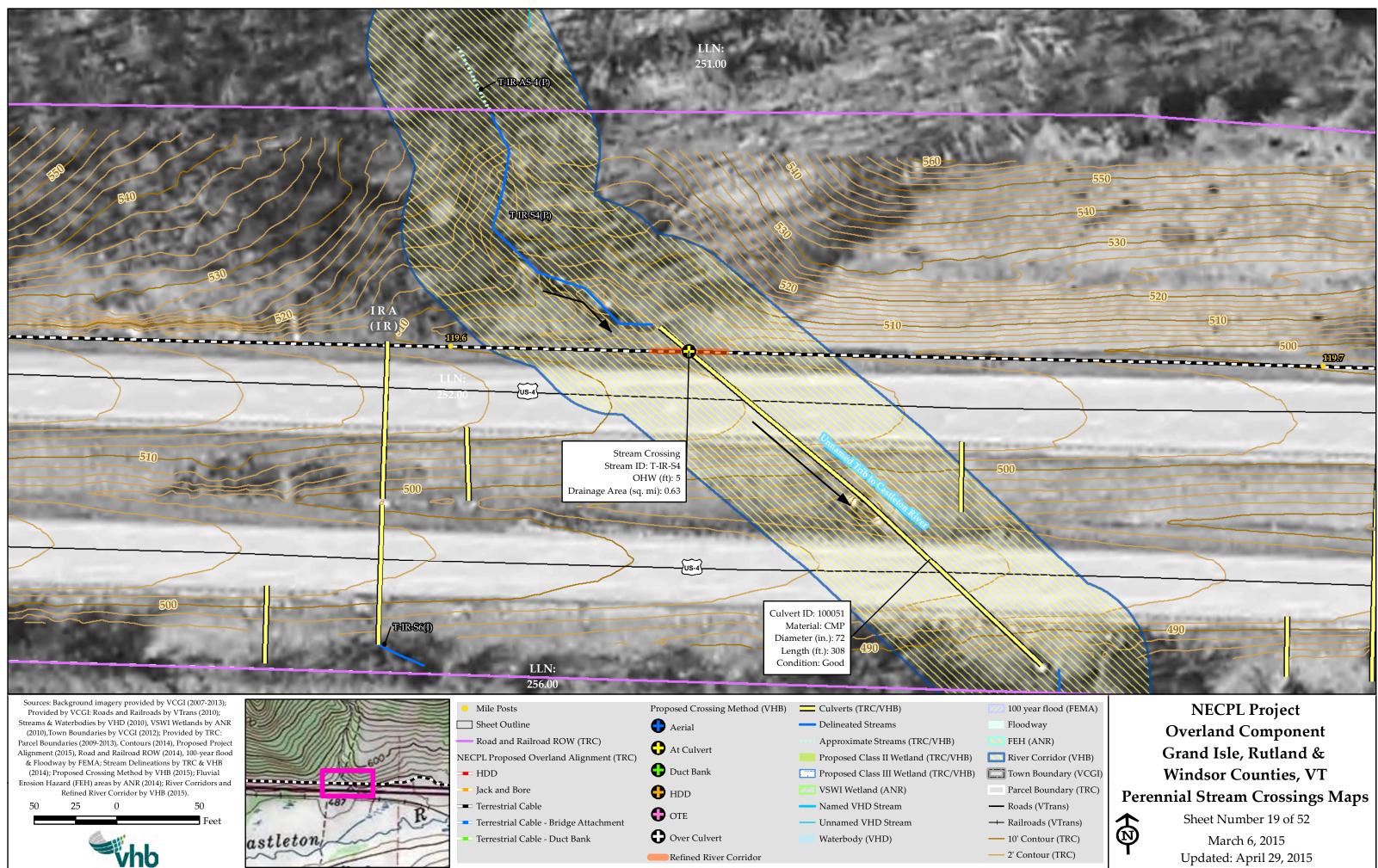


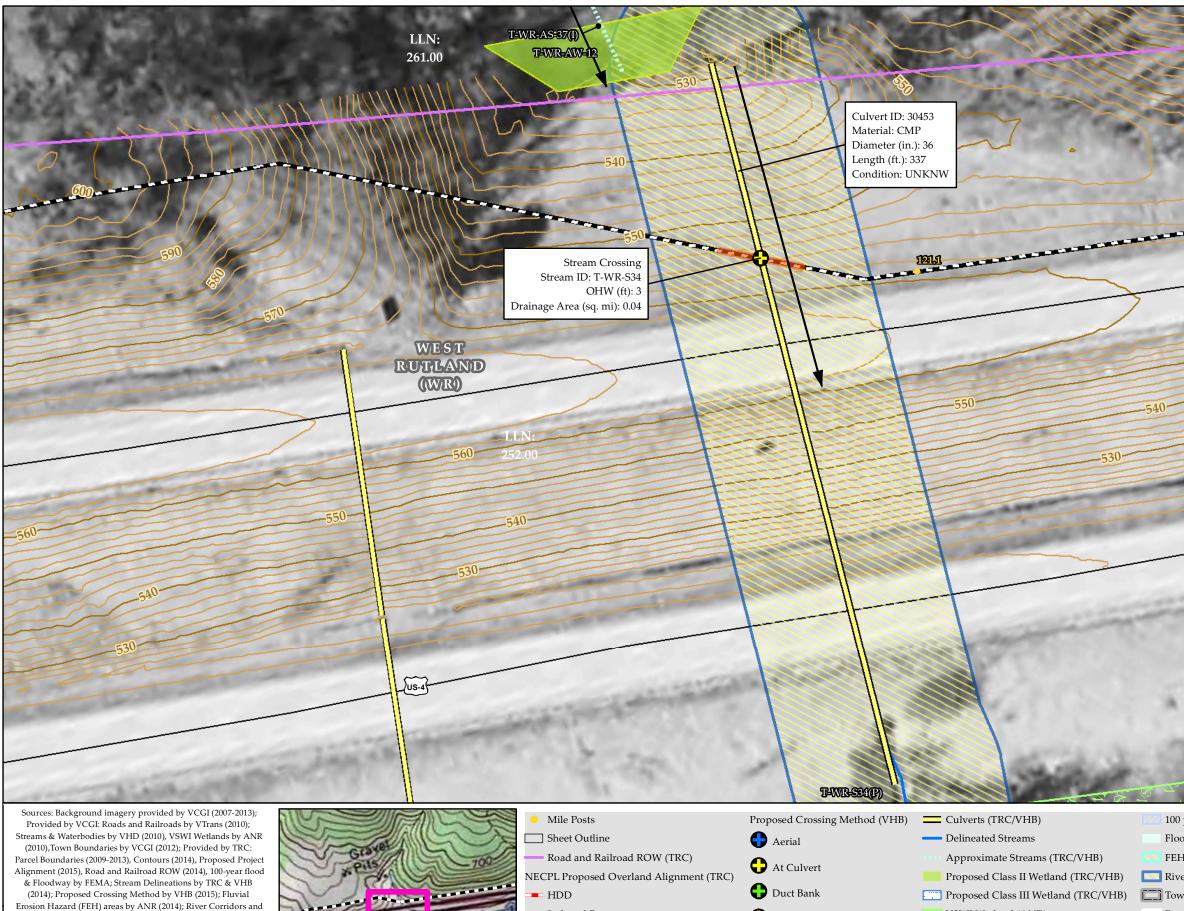






March 6, 2015 Updated: April 29, 2015









- Jack and Bore
- Terrestrial Cable
- Terrestrial Cable Bridge Attachment
- Terrestrial Cable Duct Bank
 - Refined River Corridor

🕂 HDD

OTE OTE

Over Culvert

- **VSWI** Wetland (ANR) Named VHD Stream
 - Unnamed VHD Stream Waterbody (VHD)



\\VTNFDATA\projects\57666.00 NE Clean Power Link\GIS\Project\SAP\StreamCrossing_FieldMaps_11x17_50ftscale_030515.mxd exported by:acoplin On 4/29/2015

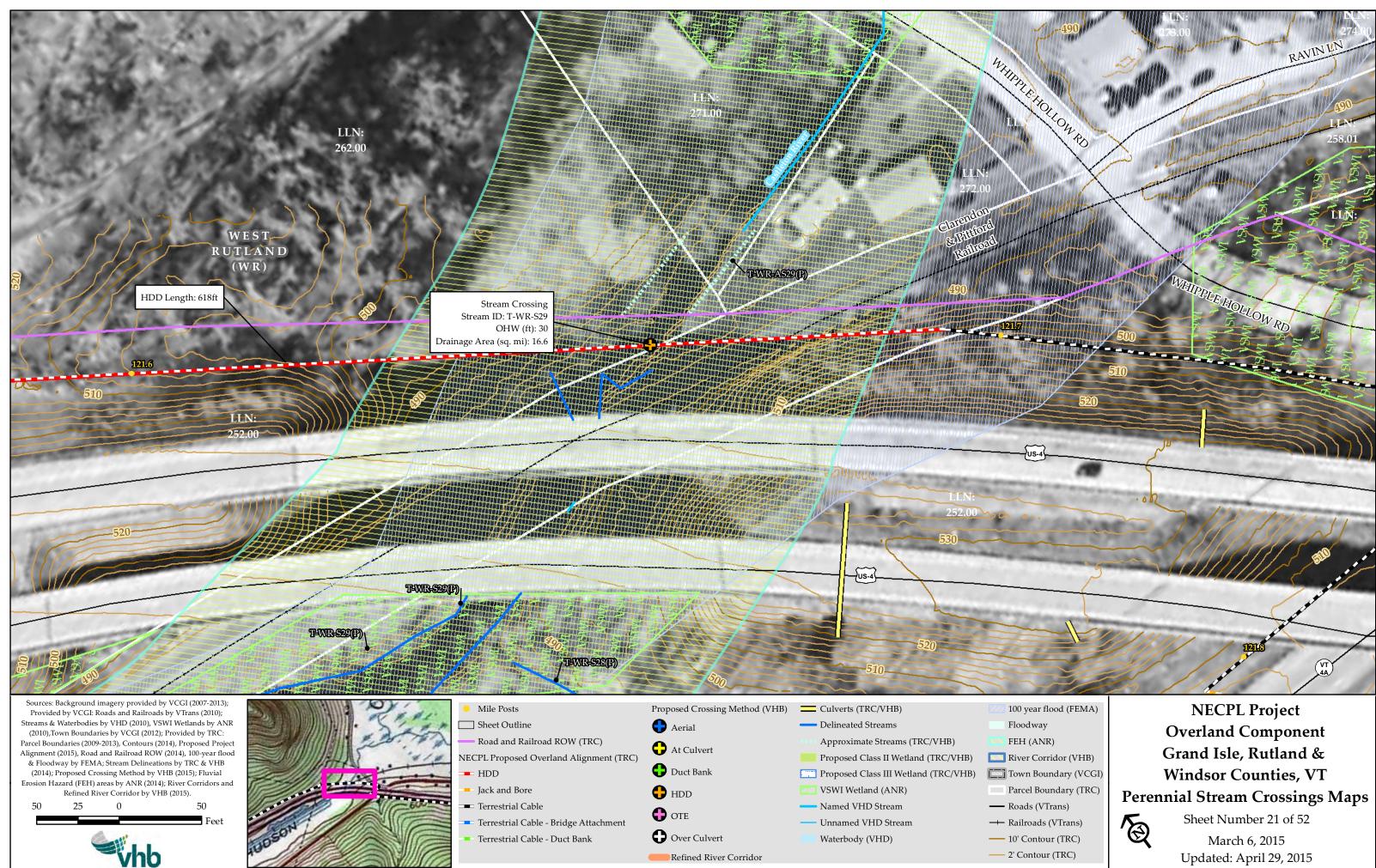
T-WR-W10

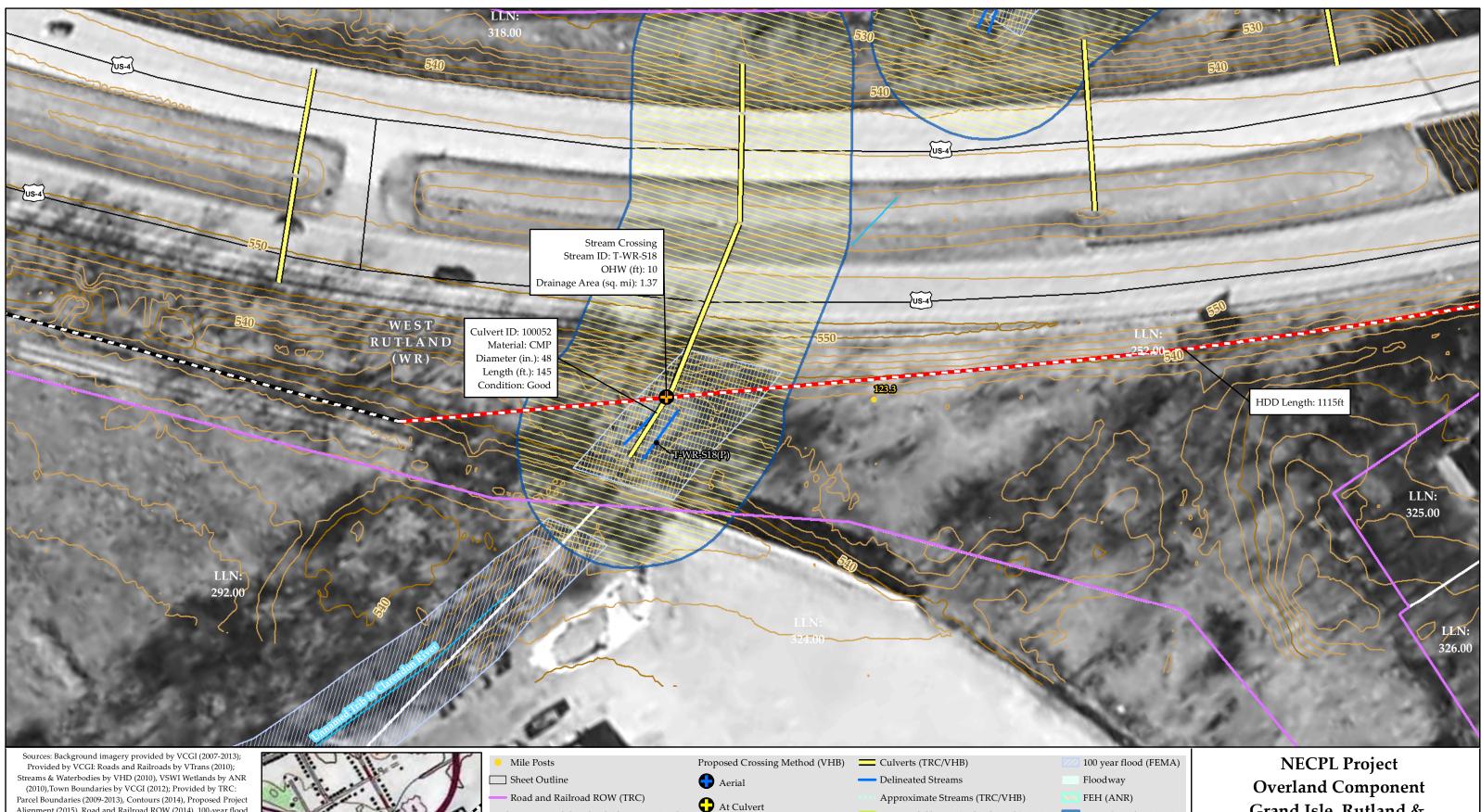
T-WR-AW-10

100 year flood (FEMA) Floodway FEH (ANR) River Corridor (VHB) Town Boundary (VCGI) Parcel Boundary (TRC) - Roads (VTrans) - 10' Contour (TRC) - 2' Contour (TRC)

NECPL Project Overland Component Grand Isle, Rutland & Windsor Counties, VT **Perennial Stream Crossings Maps** 6 Sheet Number 20 of 52 March 6, 2015 Updated: April 29, 2015

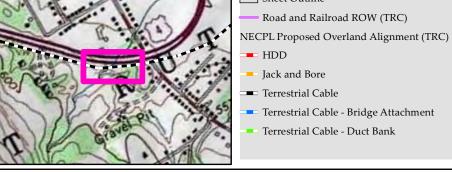
US-4





Alignment (2015), Road and Railroad ROW (2014), 100-year flood & Floodway by FEMA; Stream Delineations by TRC & VHB (2014); Proposed Crossing Method by VHB (2015); Fluvial Erosion Hazard (FEH) areas by ANR (2014); River Corridors and Refined River Corridor by VHB (2015).





Proposed Class II Wetland (TRC/VHB) Duct Bank Proposed Class III Wetland (TRC/VHB) HDD **VSWI** Wetland (ANR) Named VHD Stream OTE OTE Unnamed VHD Stream Over Culvert Waterbody (VHD)

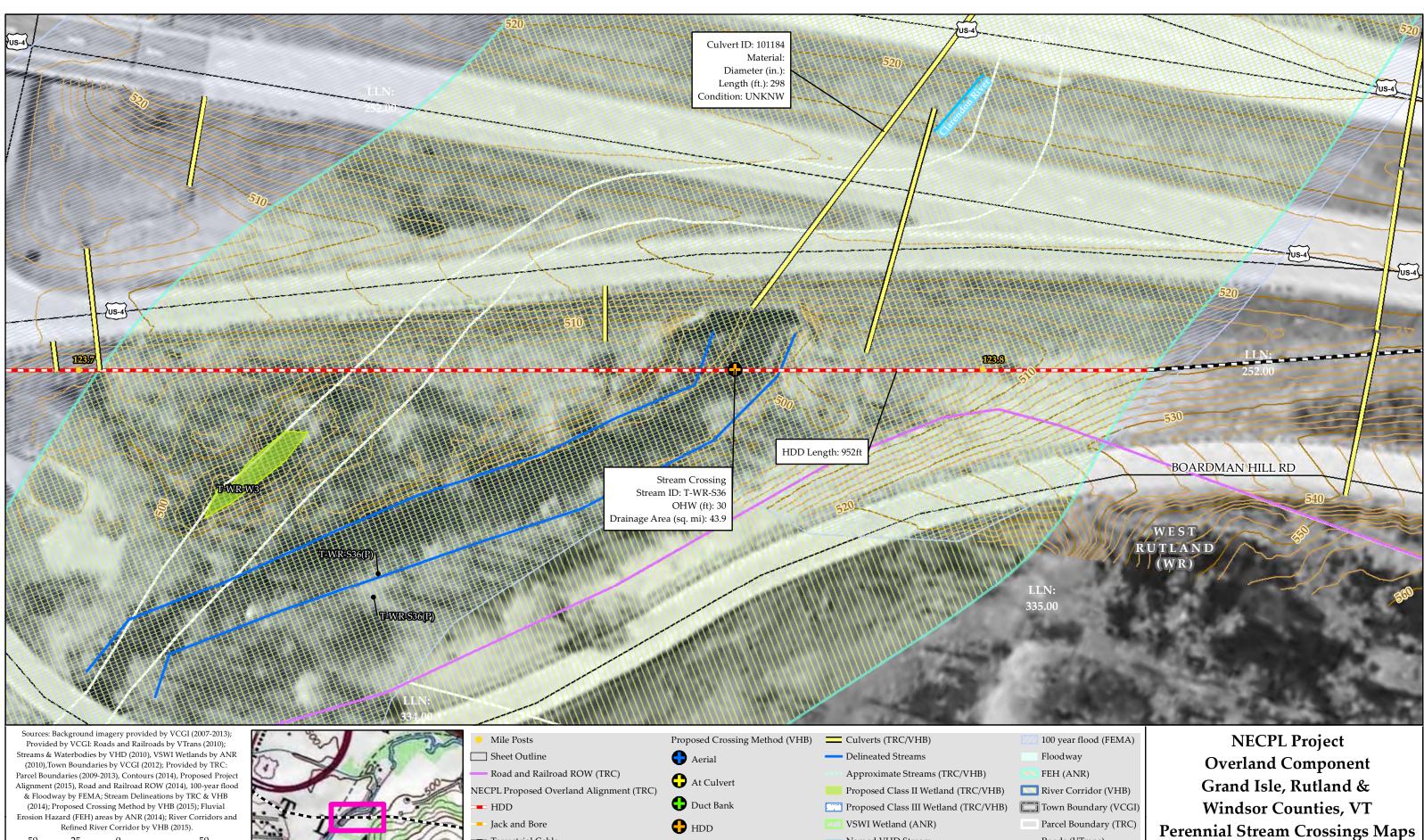
Refined River Corridor



\\VTNFDATA\projects\57666.00 NE Clean Power Link\GIS\Project\SAP\StreamCrossing_FieldMaps_11x17_50ftscale_030515.mxd exported by:acoplin On 4/29/2015

River Corridor (VHB) Town Boundary (VCGI) Parcel Boundary (TRC) - Roads (VTrans) - 10' Contour (TRC) - 2' Contour (TRC)

Grand Isle, Rutland & Windsor Counties, VT **Perennial Stream Crossings Maps** Sheet Number 22 of 52 Q March 6, 2015







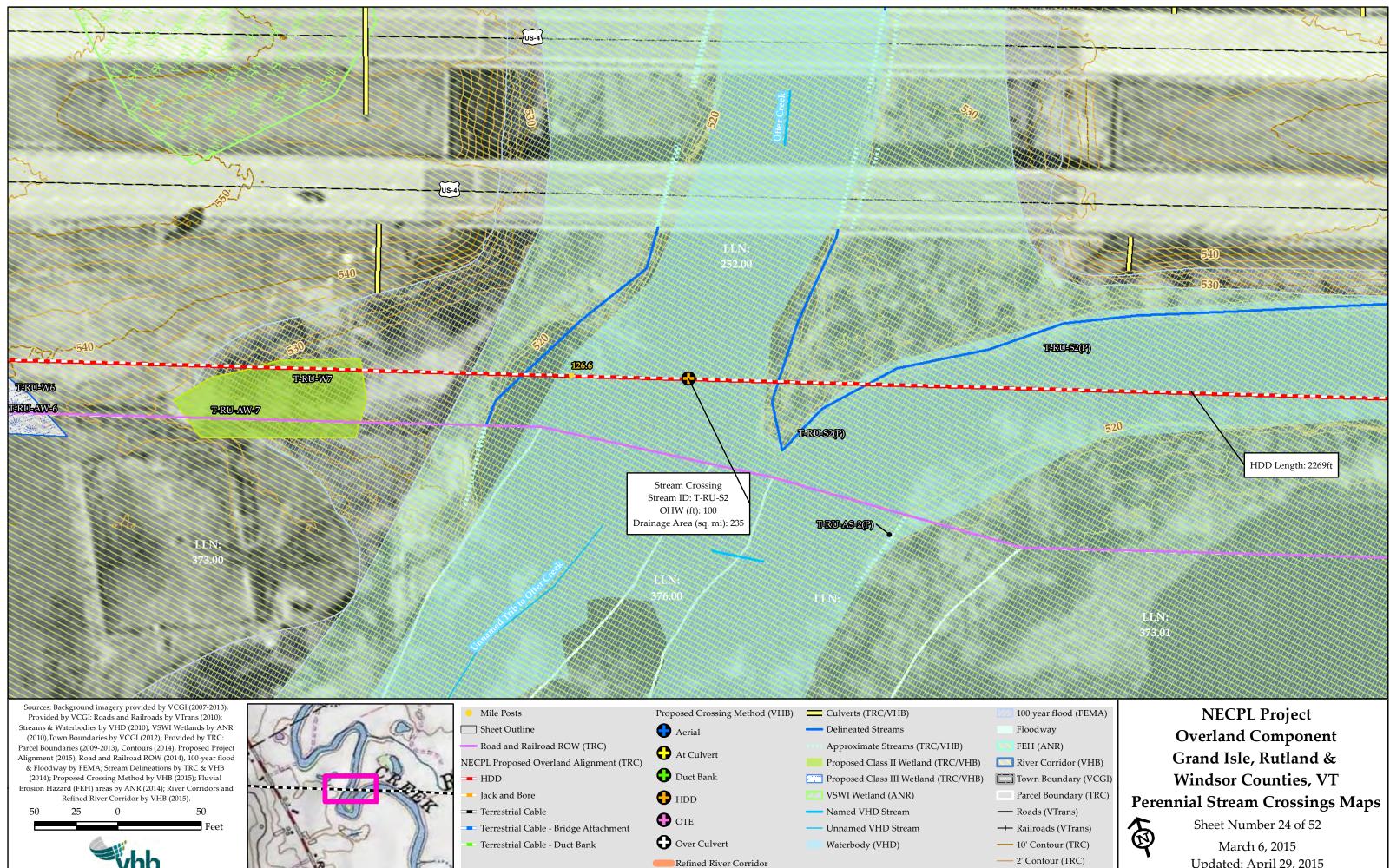


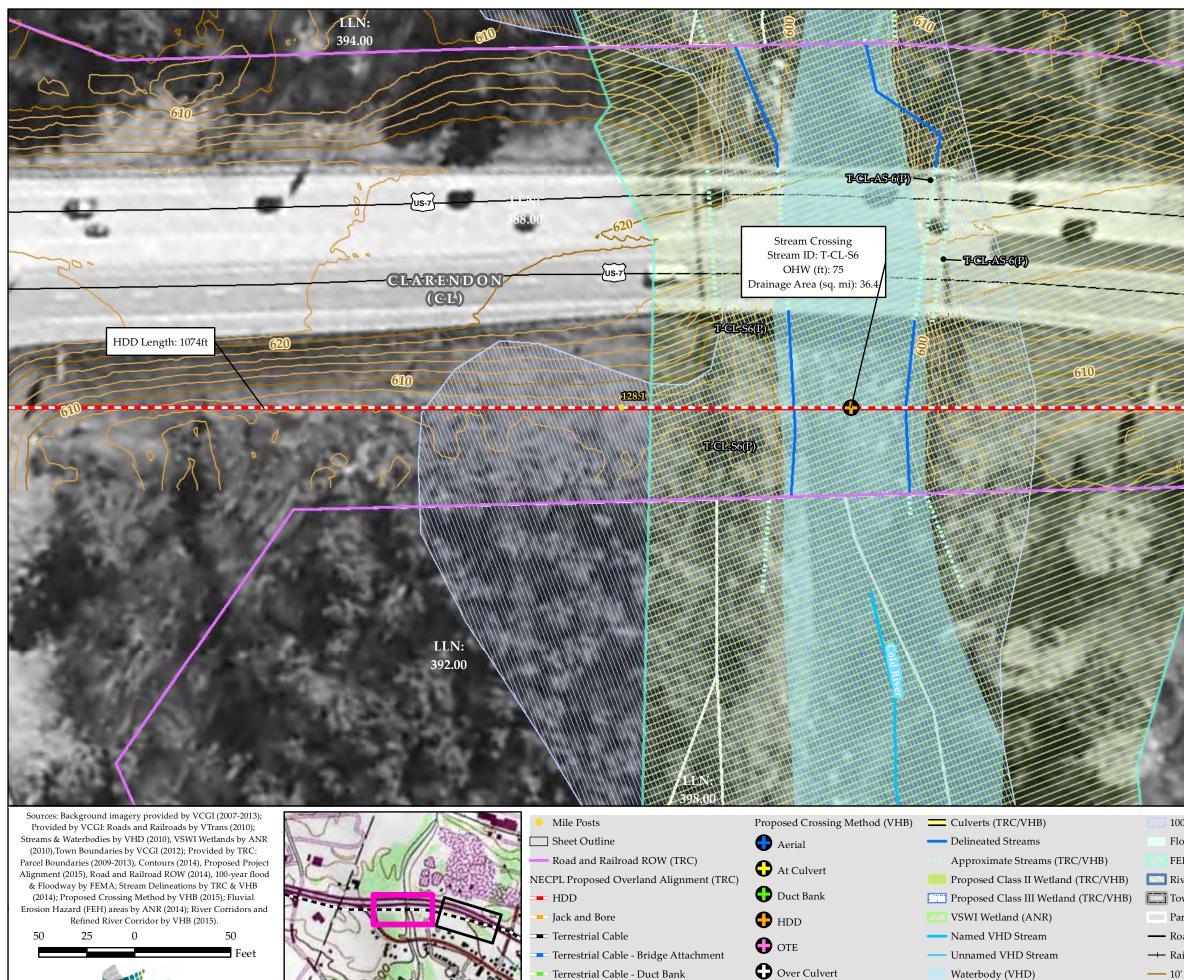


- Roads (VTrans) - 10' Contour (TRC) - 2' Contour (TRC)

Ś Sheet Number 23 of 52

March 6, 2015 Updated: April 29, 2015





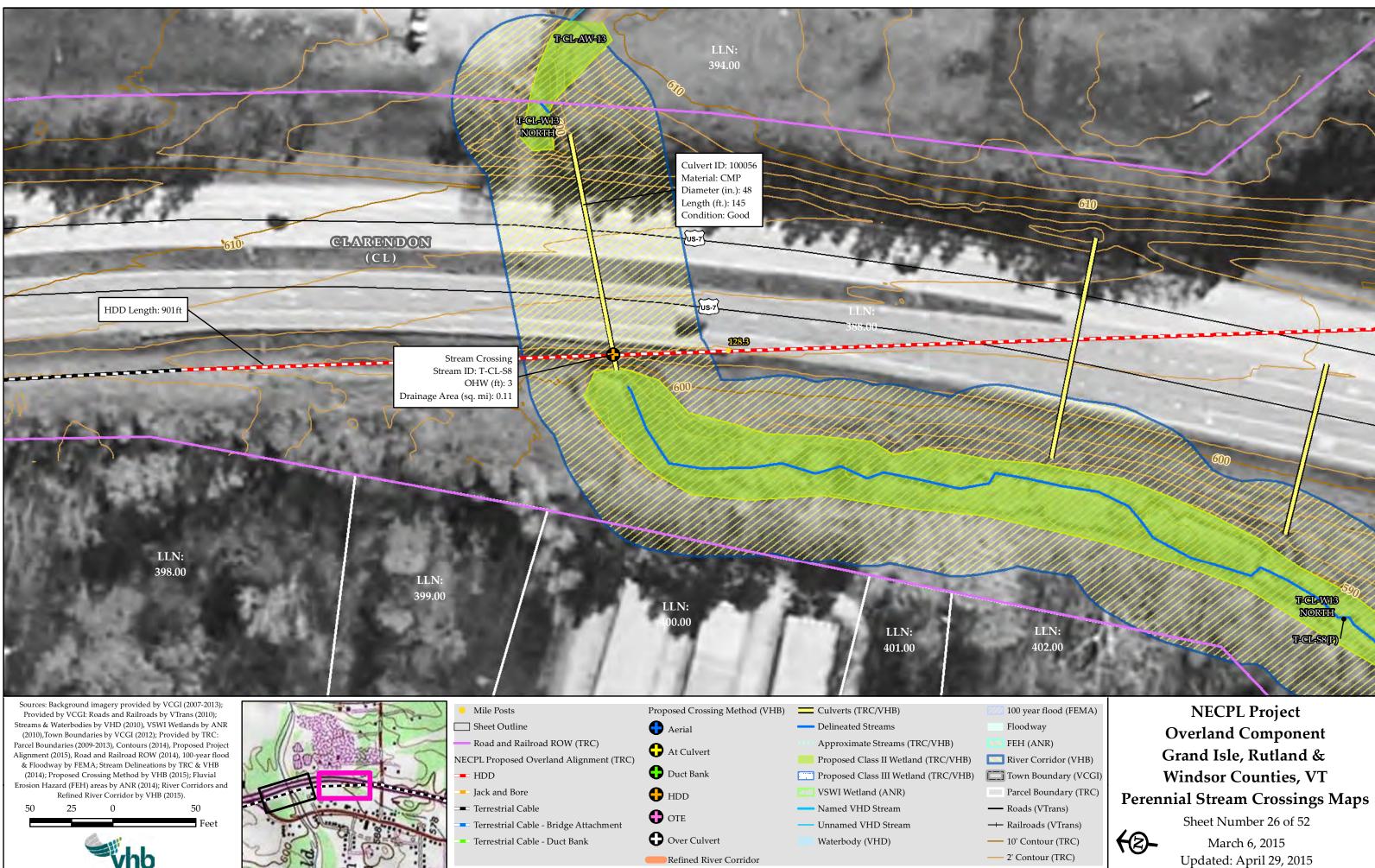
Refined River Corridor

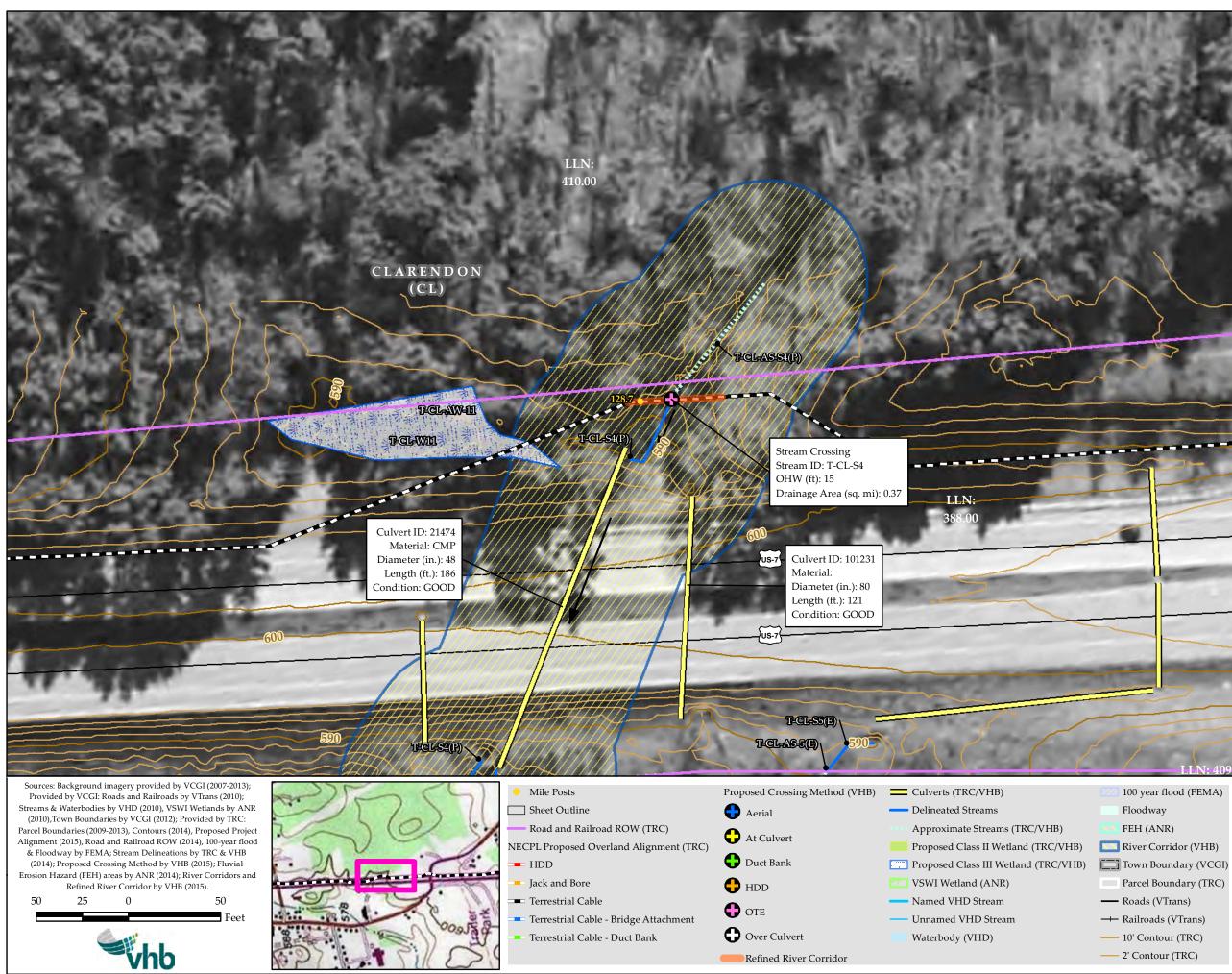
\\VTNFDATA\projects\57666.00 NE Clean Power Link\GIS\Project\SAP\StreamCrossing_FieldMaps_11x17_50ftscale_030515.mxd exported by:acoplin On 4/29/2015



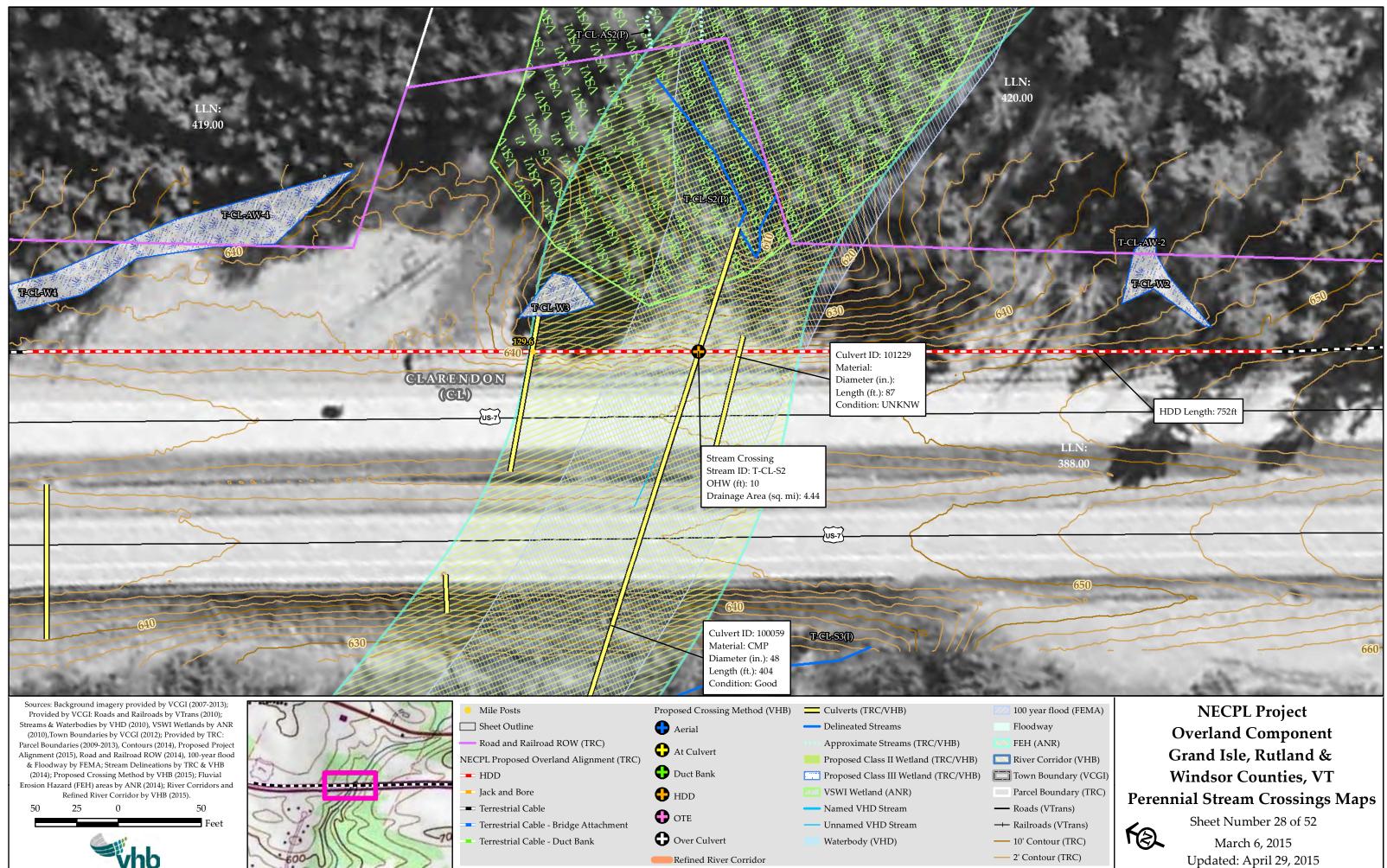
100 year flood (FEMA)
Floodway
FEH (ANR)
River Corridor (VHB)
Town Boundary (VCGI)
Parcel Boundary (TRC)
Roads (VTrans)
Railroads (VTrans)
10' Contour (TRC)
2' Contour (TRC)

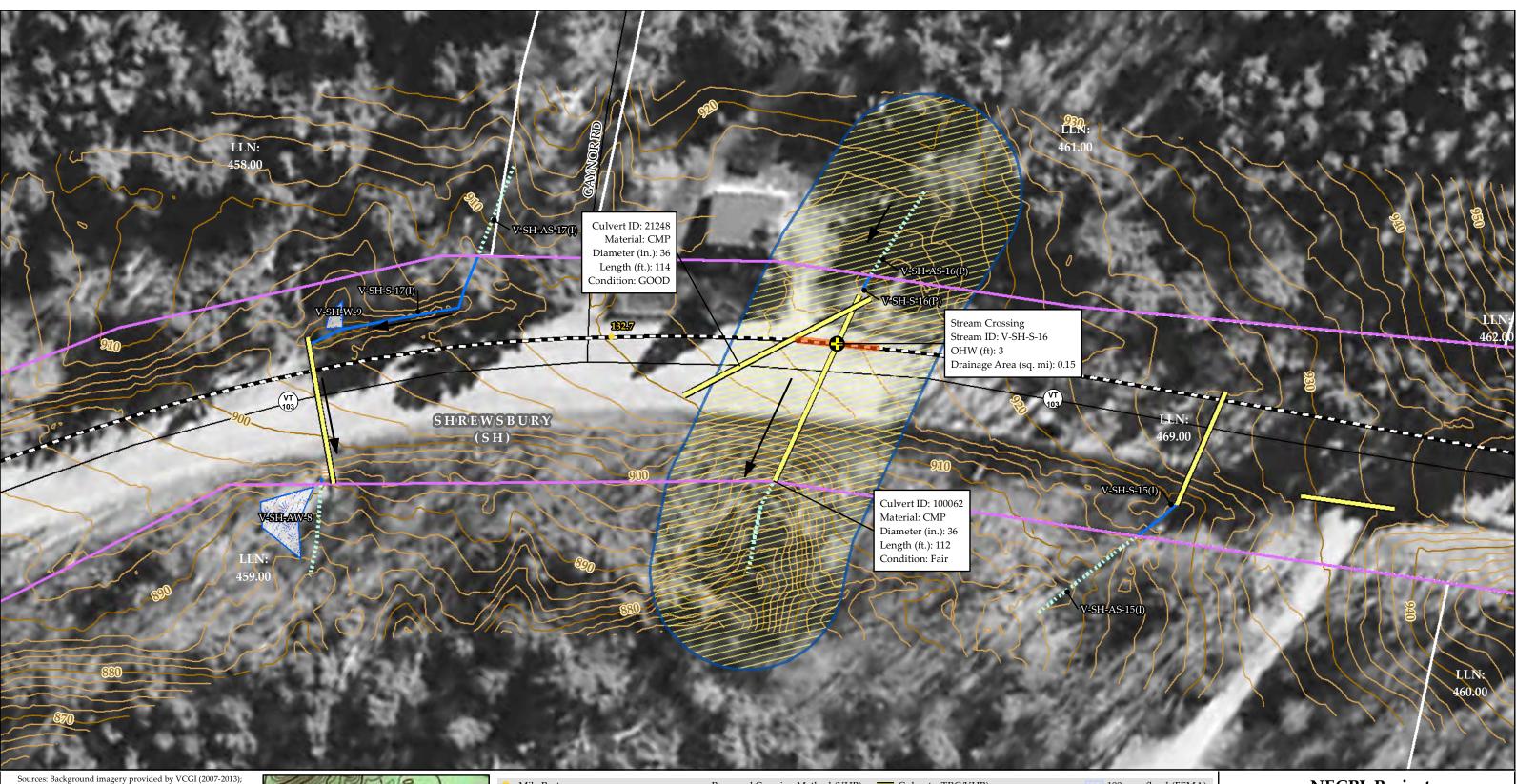
NECPL Project Overland Component Grand Isle, Rutland & Windsor Counties, VT Perennial Stream Crossings Maps Sheet Number 25 of 52 March 6, 2015 Updated: April 29, 2015

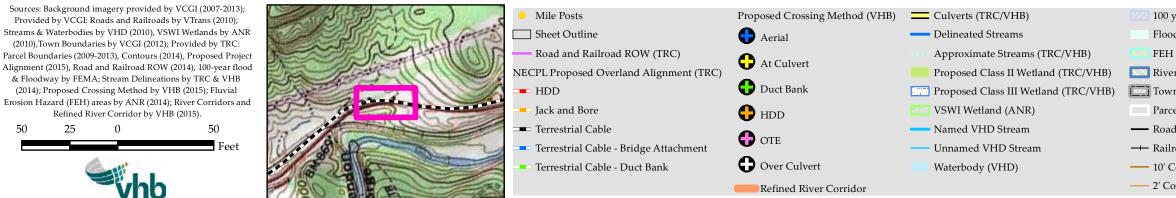




NECPL Project Overland Component Grand Isle, Rutland & Windsor Counties, VT Perennial Stream Crossings Maps Sheet Number 27 of 52 March 6, 2015 Updated: April 29, 2015

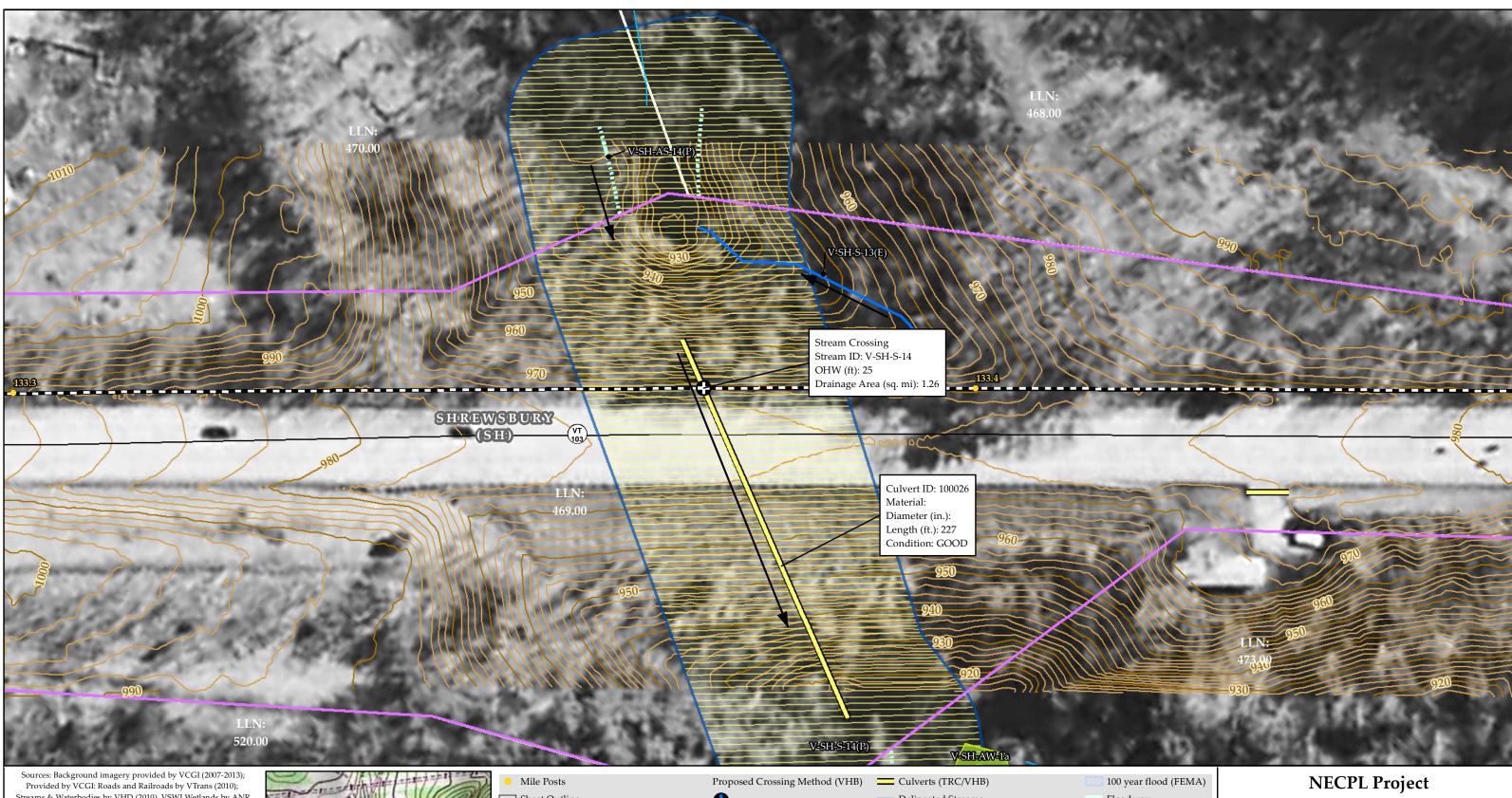


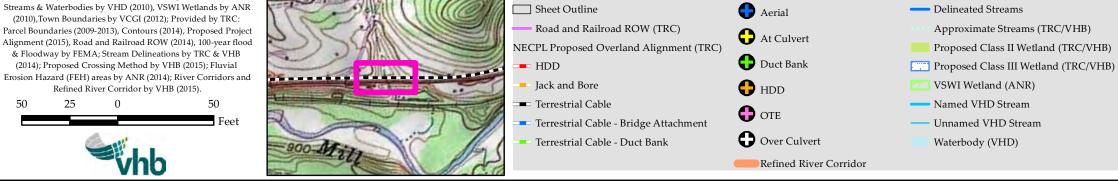




100 year flood (FEMA)
Floodway
FEH (ANR)
River Corridor (VHB)
Town Boundary (VCGI)
Parcel Boundary (TRC)
Roads (VTrans)
Railroads (VTrans)
10' Contour (TRC)
2' Contour (TRC)

NECPL Project Overland Component Grand Isle, Rutland & Windsor Counties, VT Perennial Stream Crossings Maps Sheet Number 29 of 52 March 6, 2015 Updated: April 29, 2015

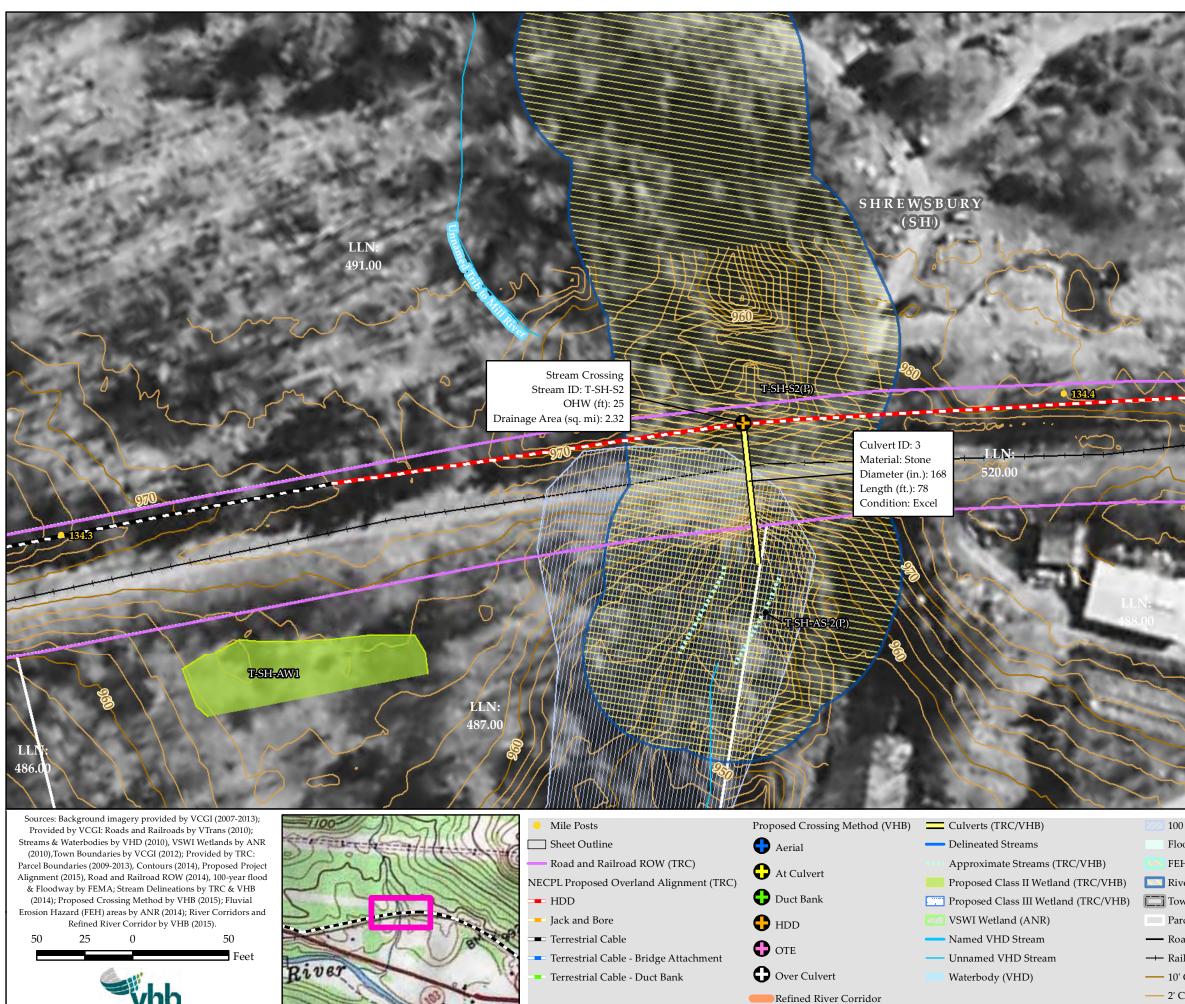




\\VTNFDATA\projects\57666.00 NE Clean Power Link\GIS\Project\SAP\StreamCrossing_FieldMaps_11x17_50ftscale_030515.mxd exported by:acoplin On 4/29/2015

100 year flood (FEMA)
Floodway
FEH (ANR)
River Corridor (VHB)
Town Boundary (VCGI)
Parcel Boundary (TRC)
Roads (VTrans)
Railroads (VTrans)
10' Contour (TRC)
2' Contour (TRC)

NECPL Project Overland Component Grand Isle, Rutland & Windsor Counties, VT Perennial Stream Crossings Maps Sheet Number 30 of 52 March 6, 2015 Updated: April 29, 2015



\\VTNFDATA\projects\57666.00 NE Clean Power Link\GIS\Project\SAP\StreamCrossing_FieldMaps_11x17_50ftscale_030515.mxd exported by:acoplin On 4/29/2015

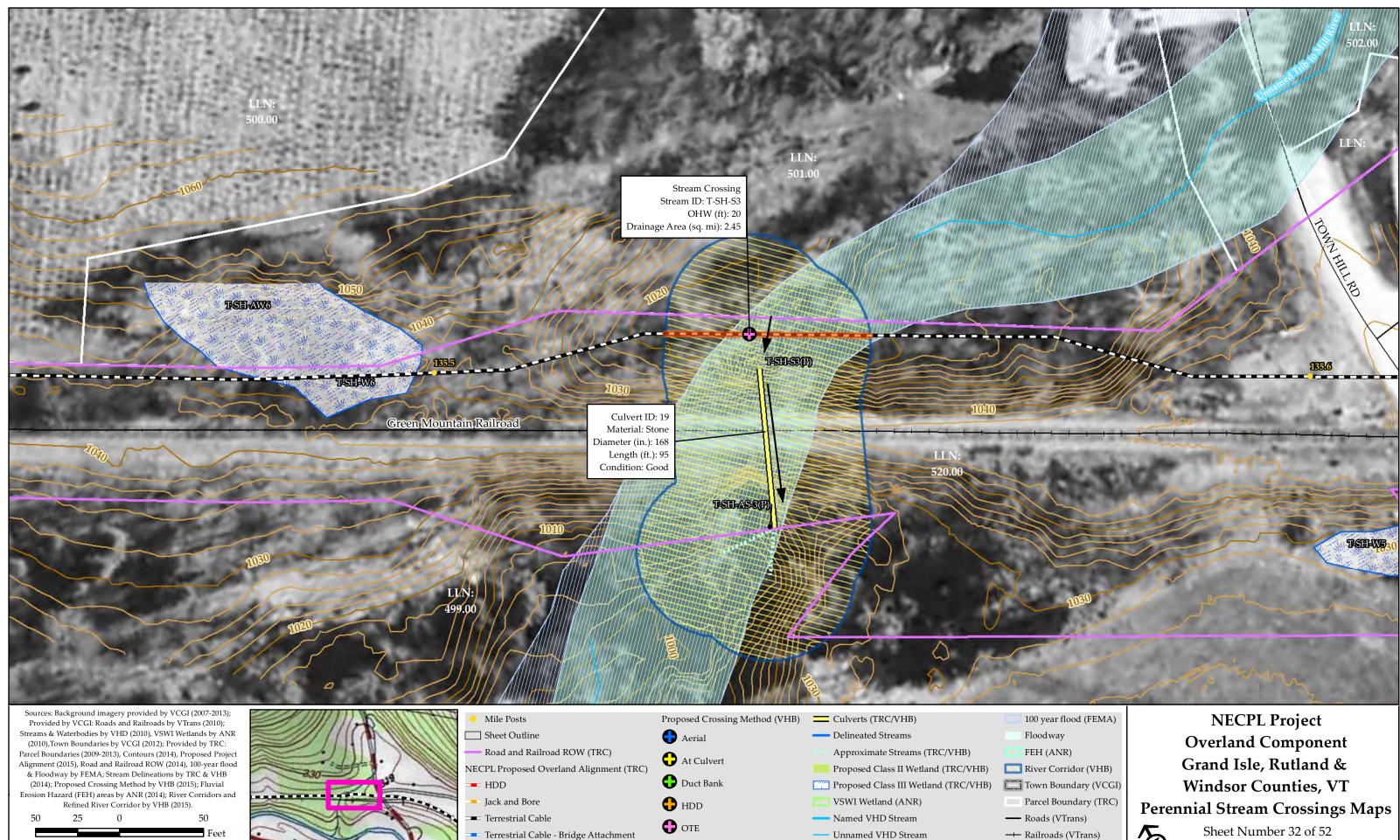
HDD Length: 502ft

Green Mountain Railroad

100 year flood (FEMA)
Floodway
FEH (ANR)
River Corridor (VHB)
Town Boundary (VCGI)
Parcel Boundary (TRC)
Roads (VTrans)
Railroads (VTrans)
10' Contour (TRC)
2' Contour (TRC)

NECPL Project Overland Component Grand Isle, Rutland & Windsor Counties, VT Perennial Stream Crossings Maps Sheet Number 31 of 52 March 6, 2015

March 6, 2015 Updated: April 29, 2015



Over Culvert

Refined River Corridor

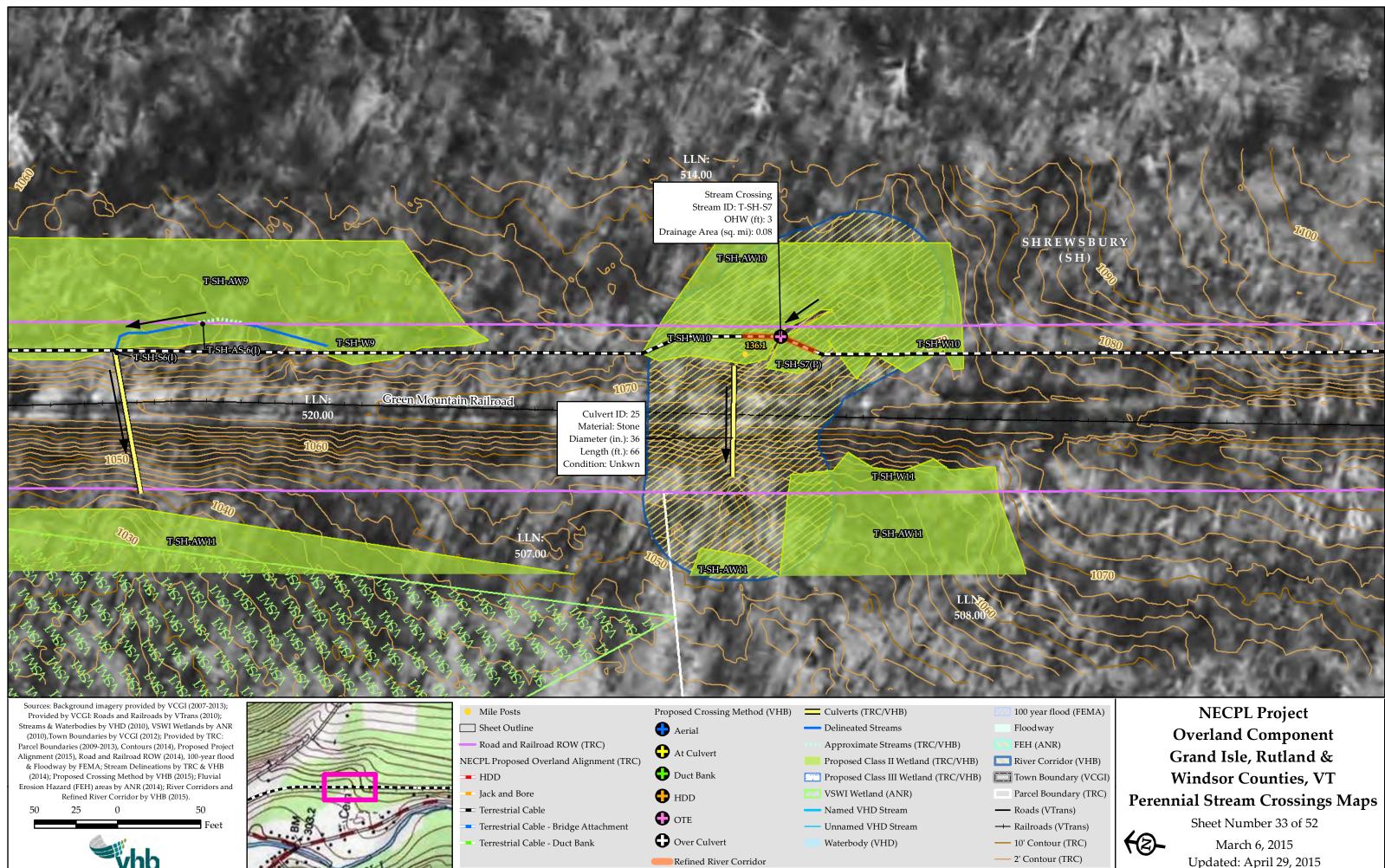
Waterbody (VHD)

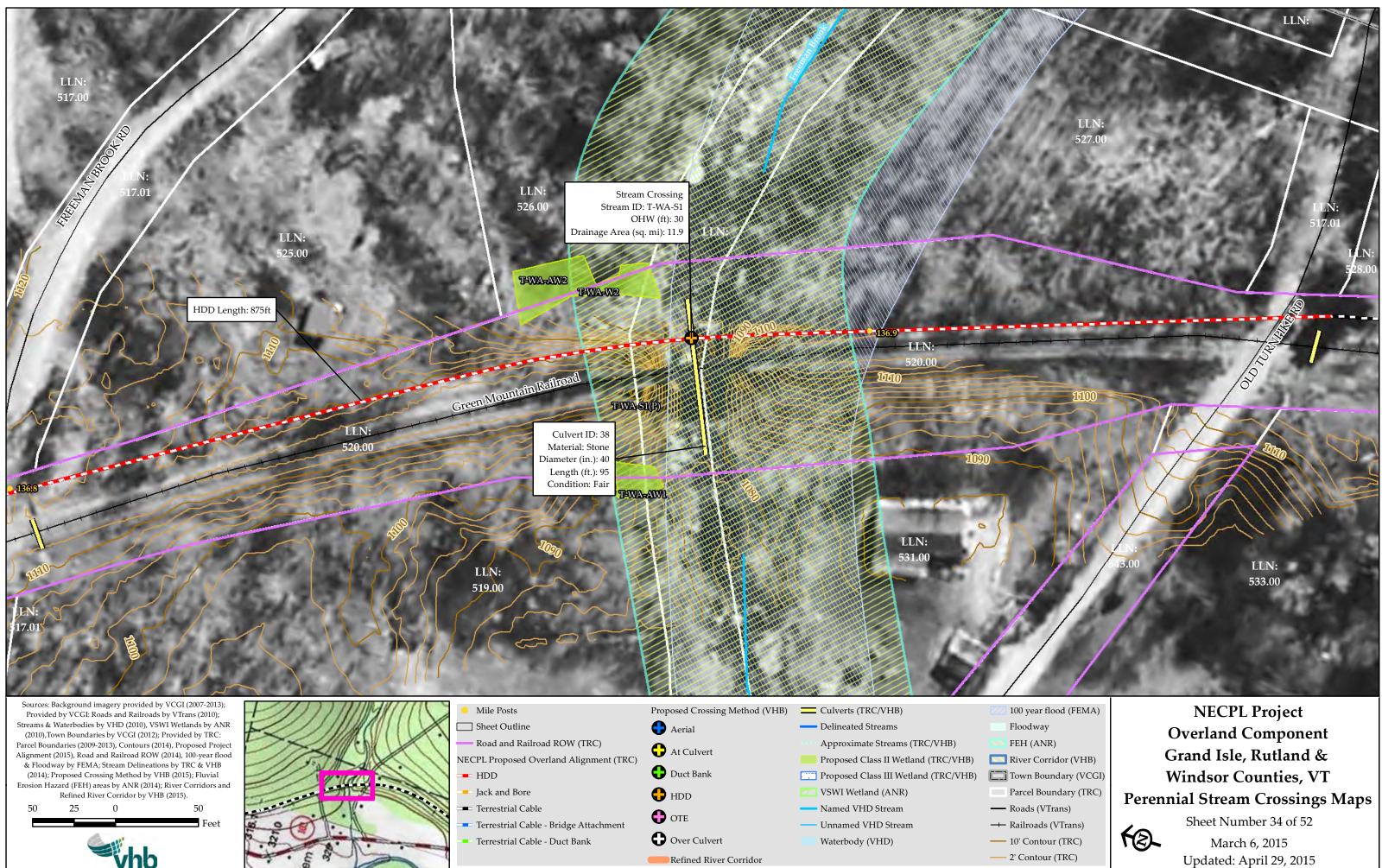
Terrestrial Cable - Duct Bank

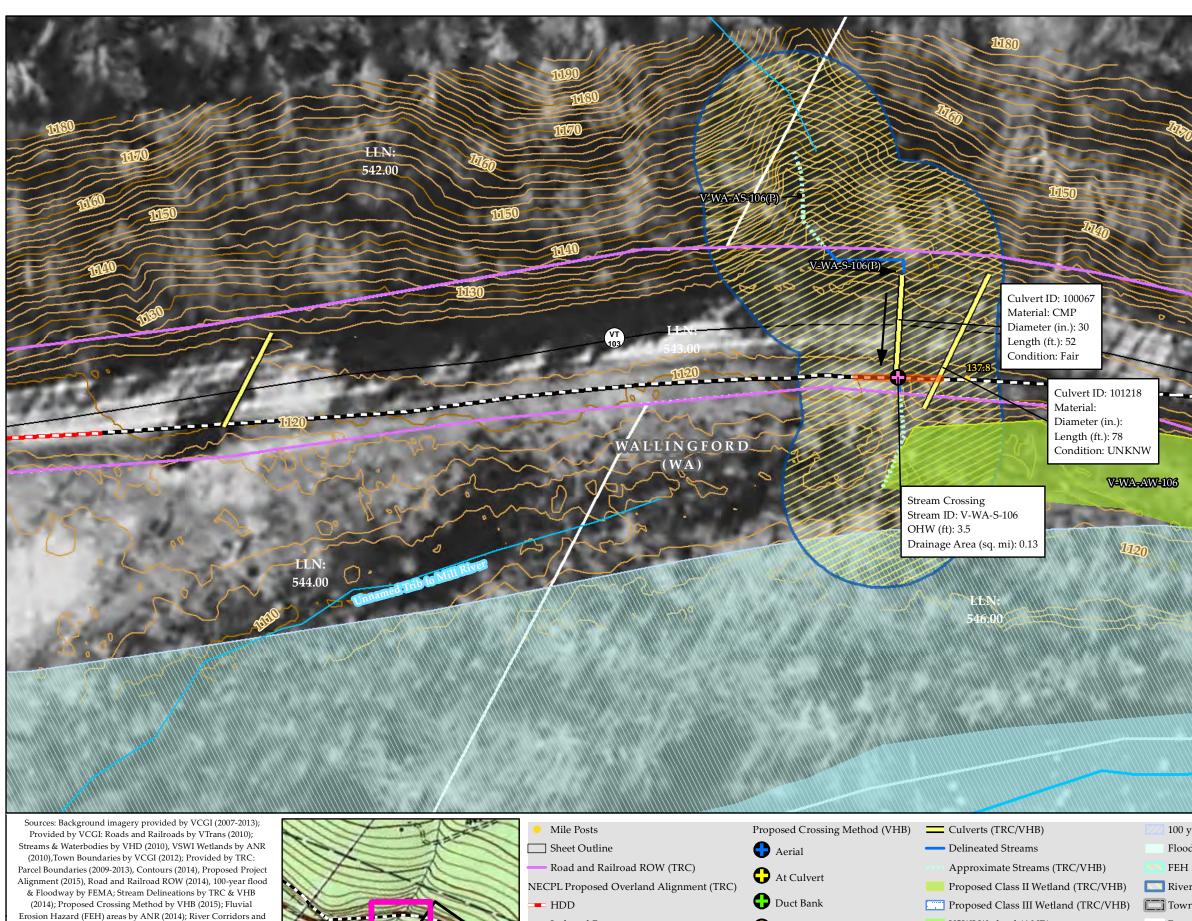
\\VTNFDATA\projects\57666.00 NE Clean Power Link\GIS\Project\SAP\StreamCrossing_FieldMaps_11x17_50ftscale_030515.mxd exported by:acoplin On 4/29/2015

- 10' Contour (TRC) - 2' Contour (TRC)

Sheet Number 32 of 52 **A** March 6, 2015 Updated: April 29, 2015











- Jack and Bore
- Terrestrial Cable
- Terrestrial Cable Bridge Attachment
- Terrestrial Cable Duct Bank

🕂 HDD

OTE OTE

- Over Culvert
- Refined River Corridor
- **VSWI** Wetland (ANR) — Named VHD Stream Unnamed VHD Stream Waterbody (VHD)

\\VTNFDATA\projects\57666.00 NE Clean Power Link\GIS\Project\SAP\StreamCrossing_FieldMaps_11x17_50ftscale_030515.mxd exported by:acoplin On 4/29/2015



CALCULAR DE LA CALCUL

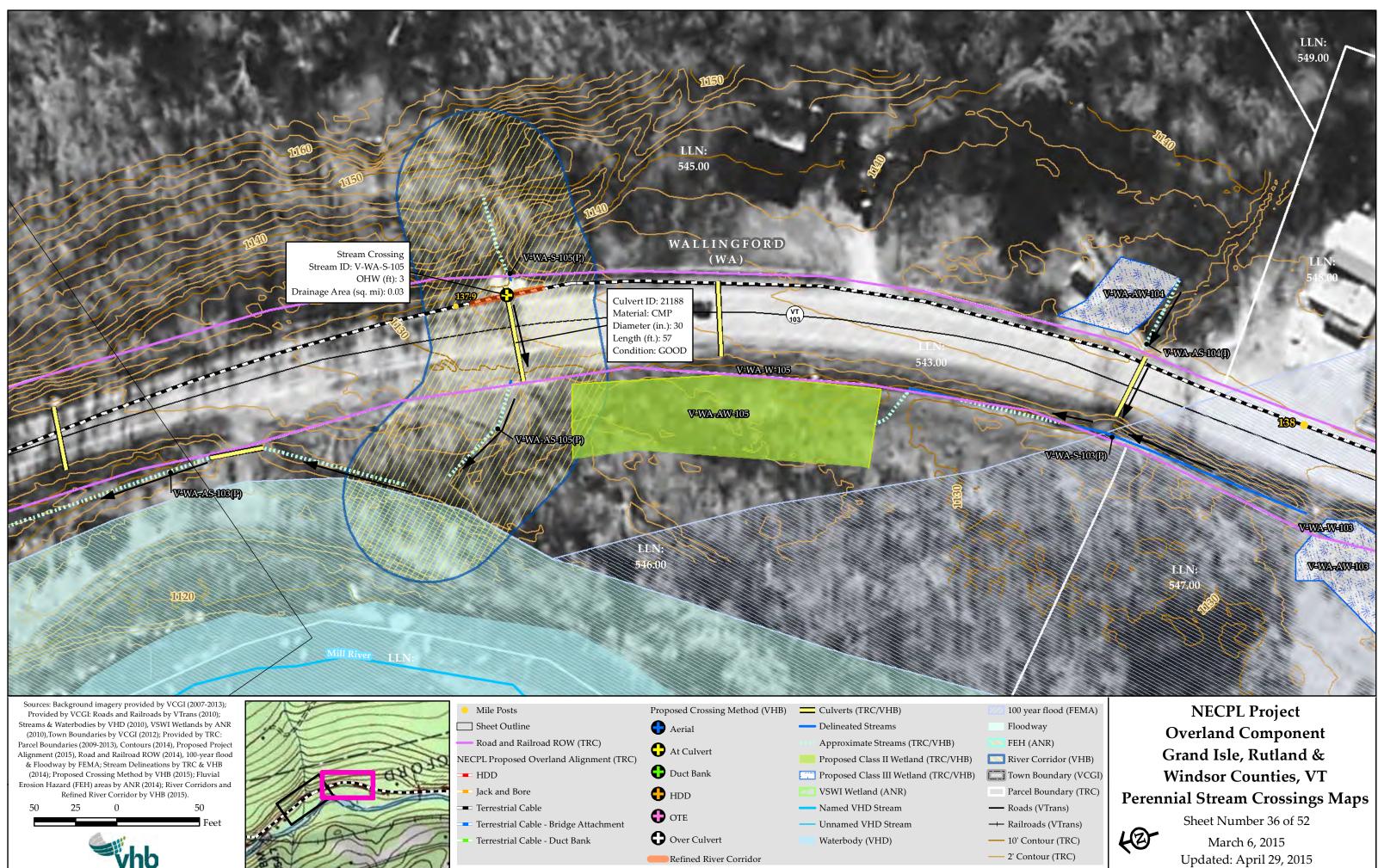
THE REAL PROPERTY OF THE REAL

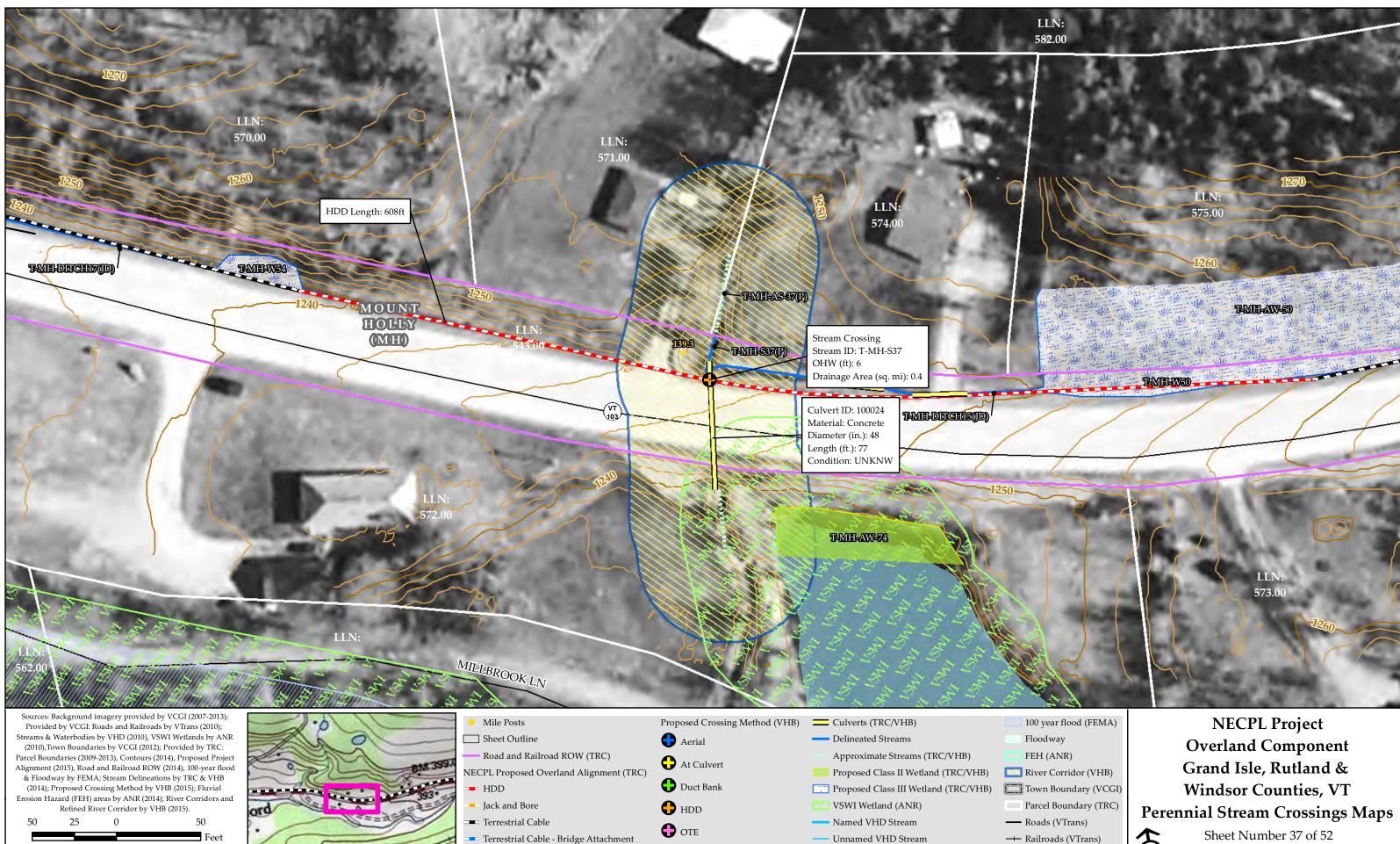
-WA-AS-103/F

LLN:

100 year flood (FEMA) Floodway FEH (ANR) River Corridor (VHB) Town Boundary (VCGI) Parcel Boundary (TRC) - Roads (VTrans) - 10' Contour (TRC) - 2' Contour (TRC)

NECPL Project Overland Component Grand Isle, Rutland & Windsor Counties, VT **Perennial Stream Crossings Maps** Sheet Number 35 of 52 F2 March 6, 2015



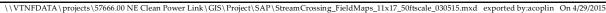


Over Culvert

Refined River Corridor

Waterbody (VHD)

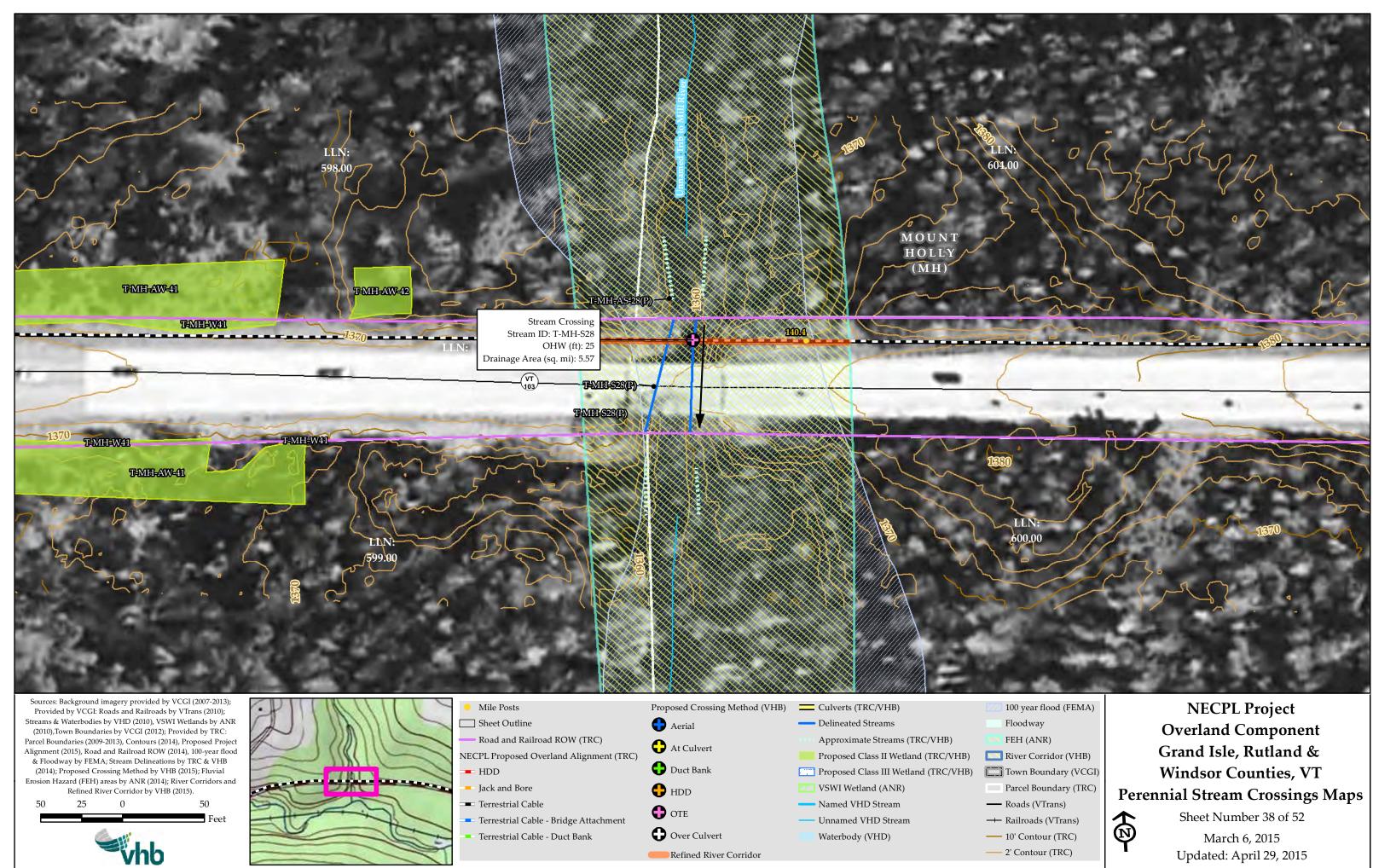
Terrestrial Cable - Duct Bank

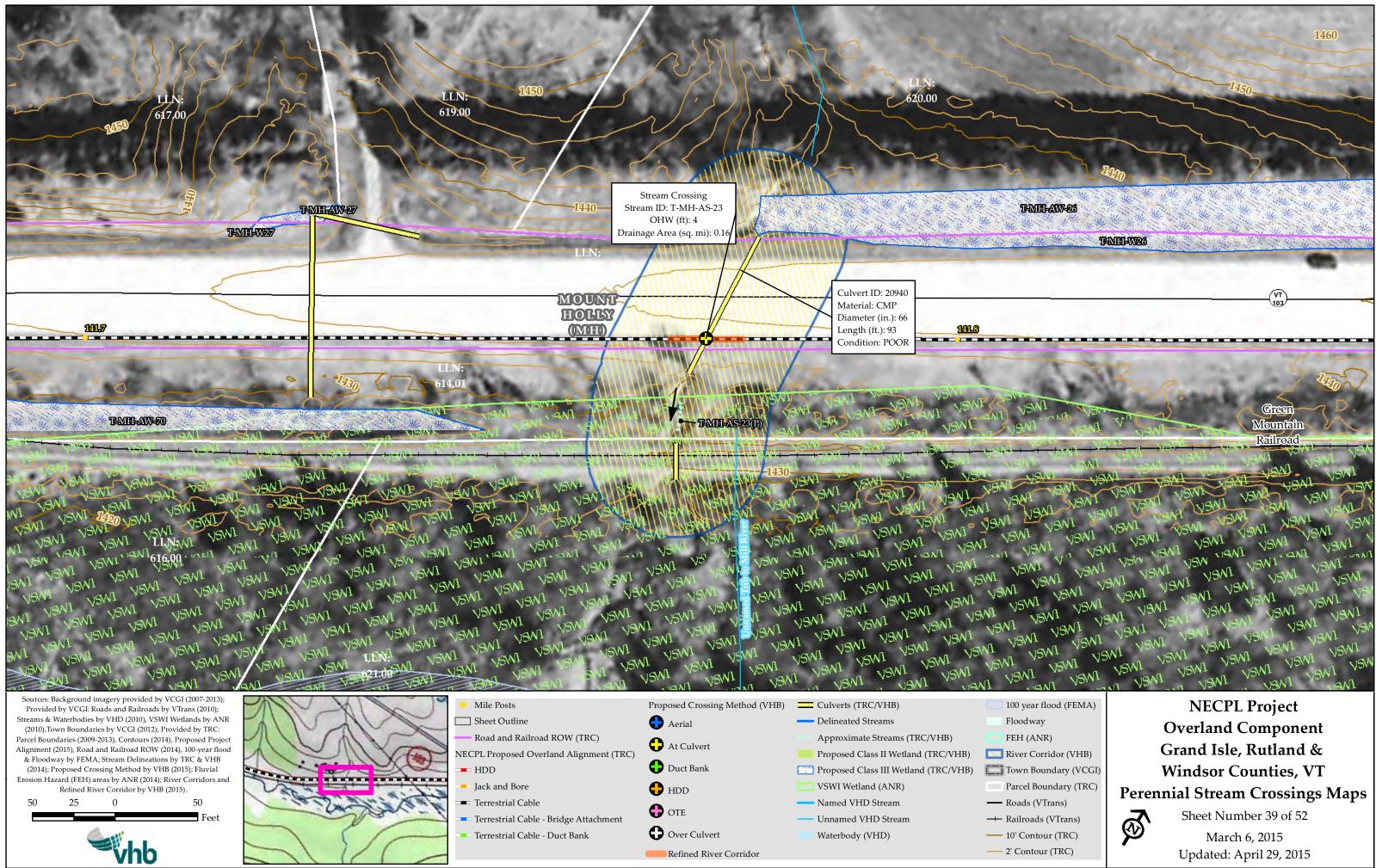


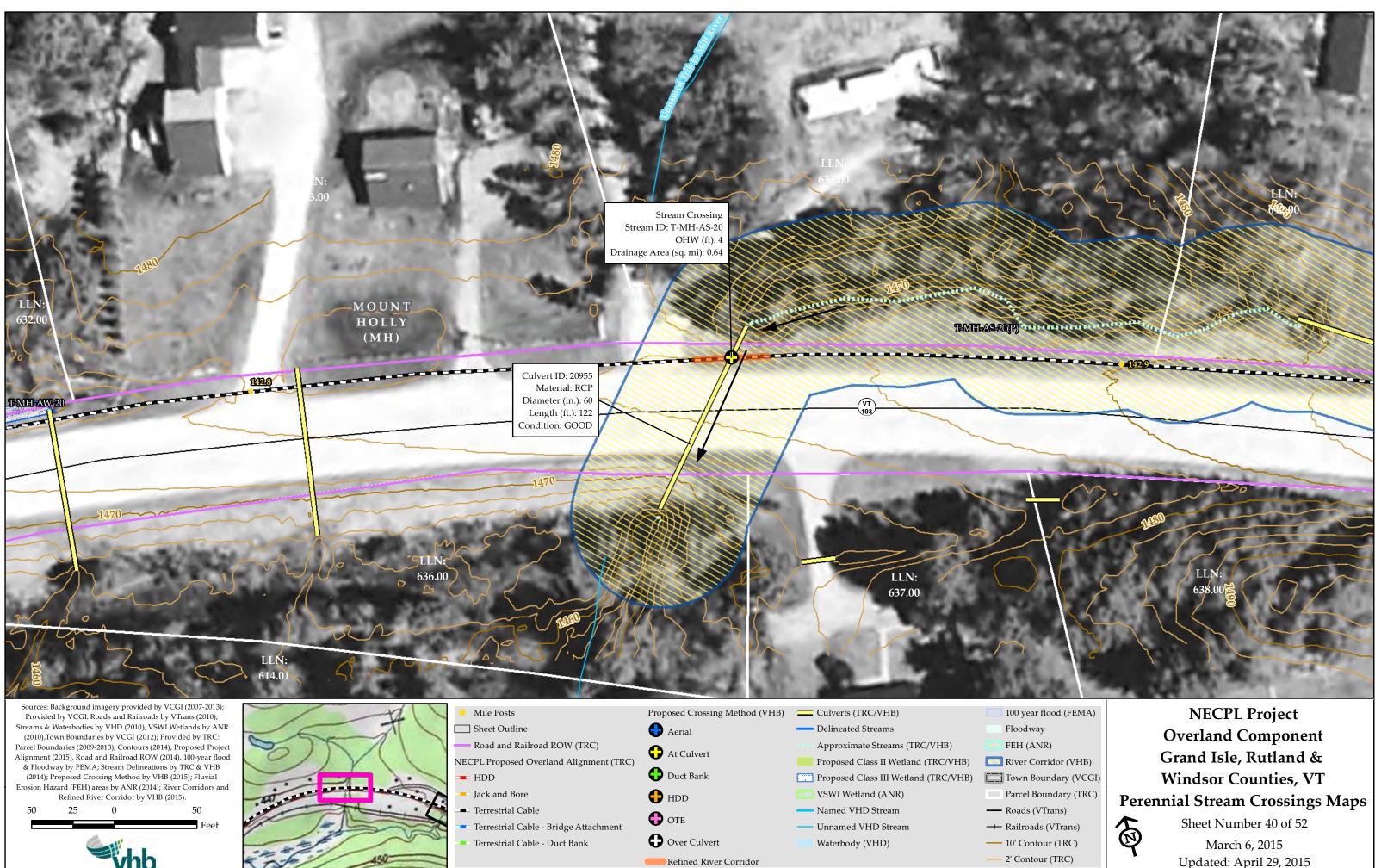


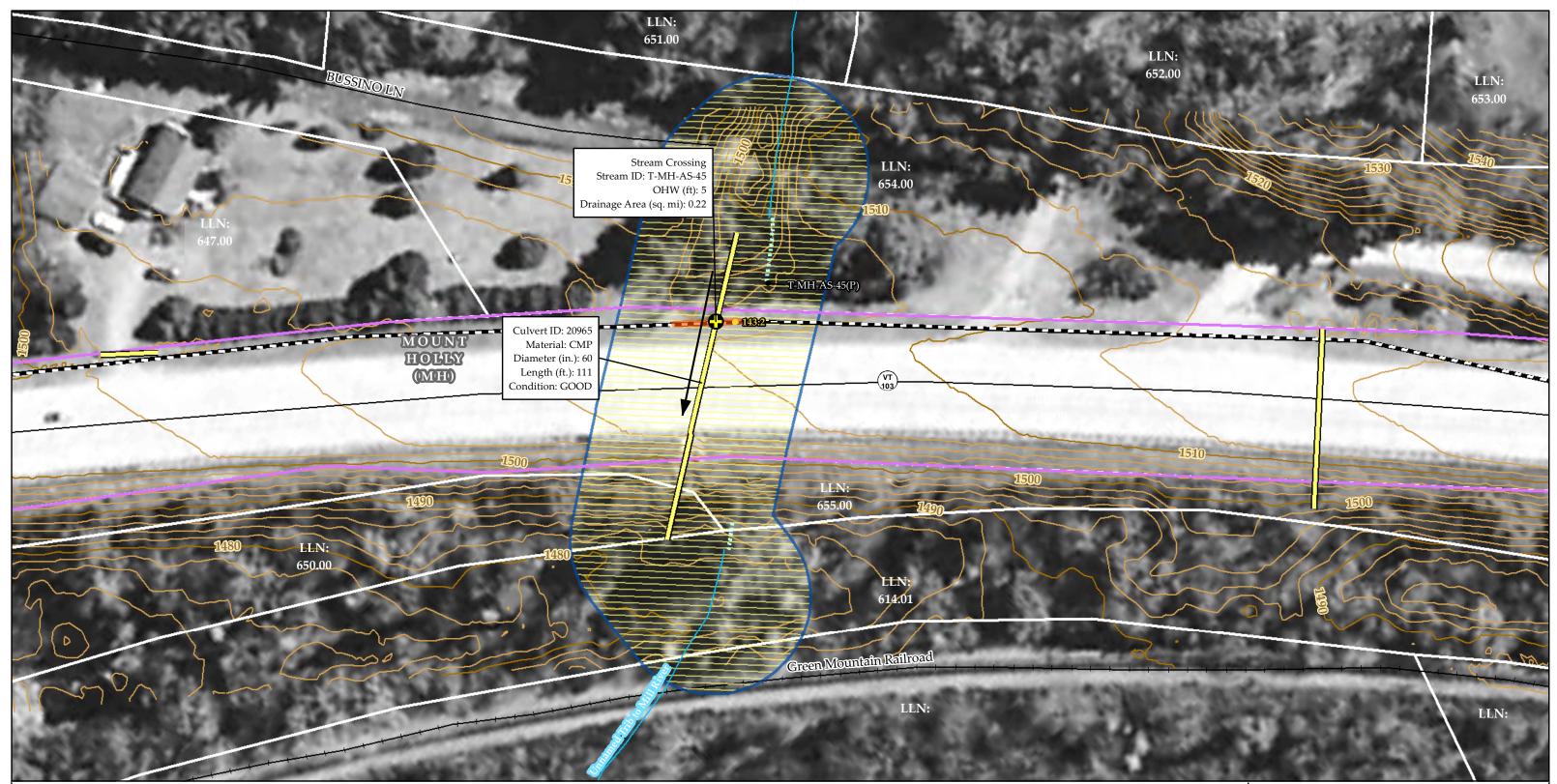
- 10' Contour (TRC) - 2' Contour (TRC)

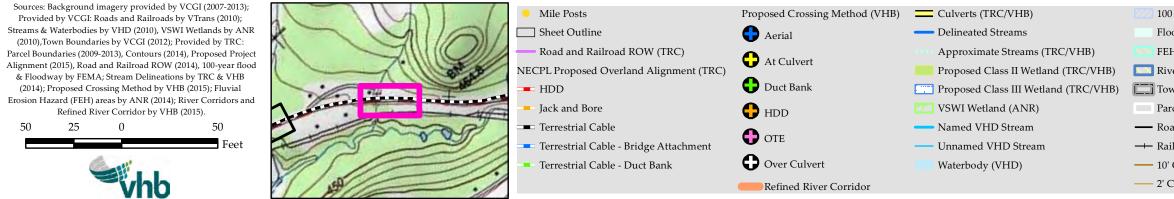
Sheet Number 37 of 52 Ø March 6, 2015 Updated: April 29, 2015





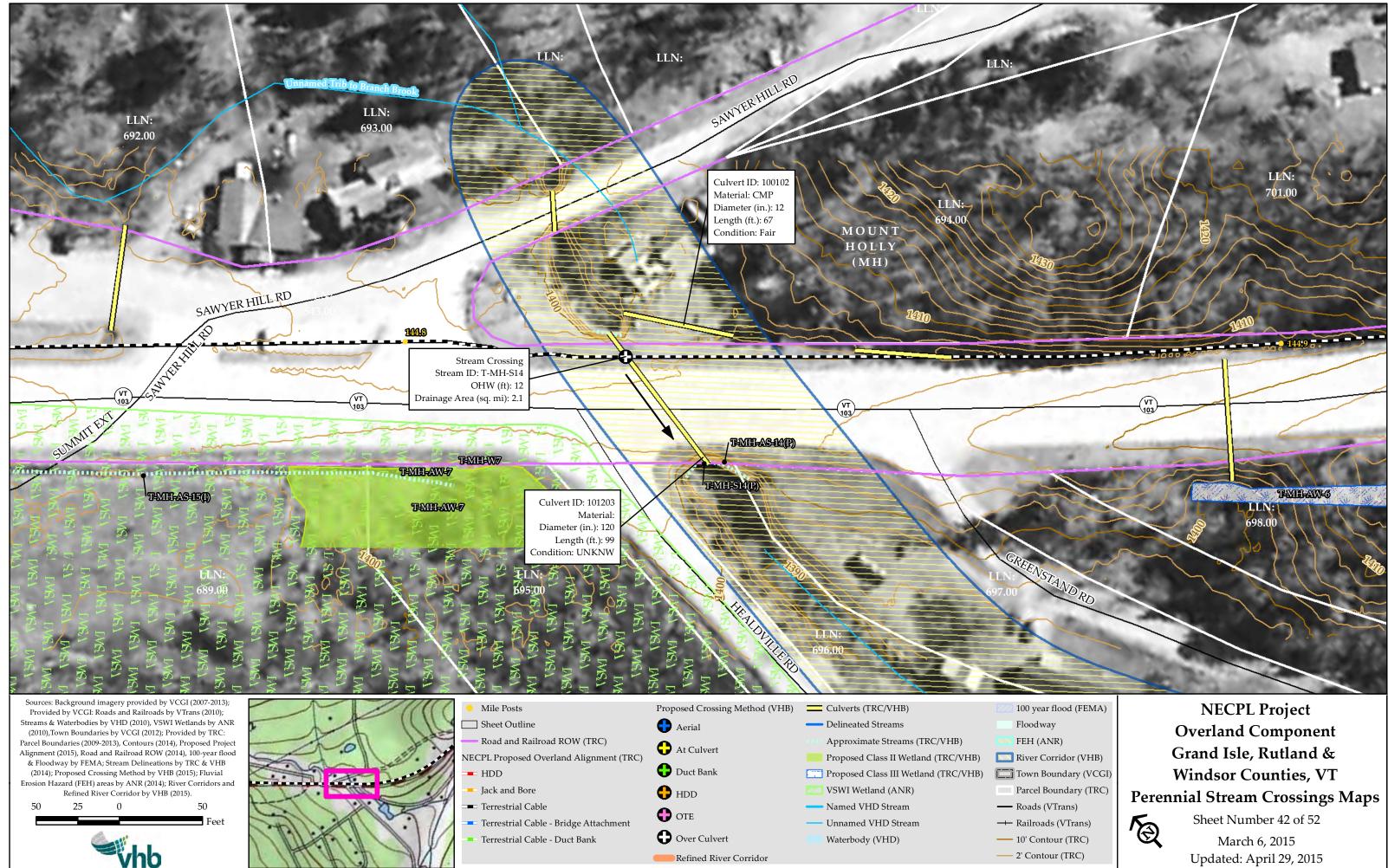


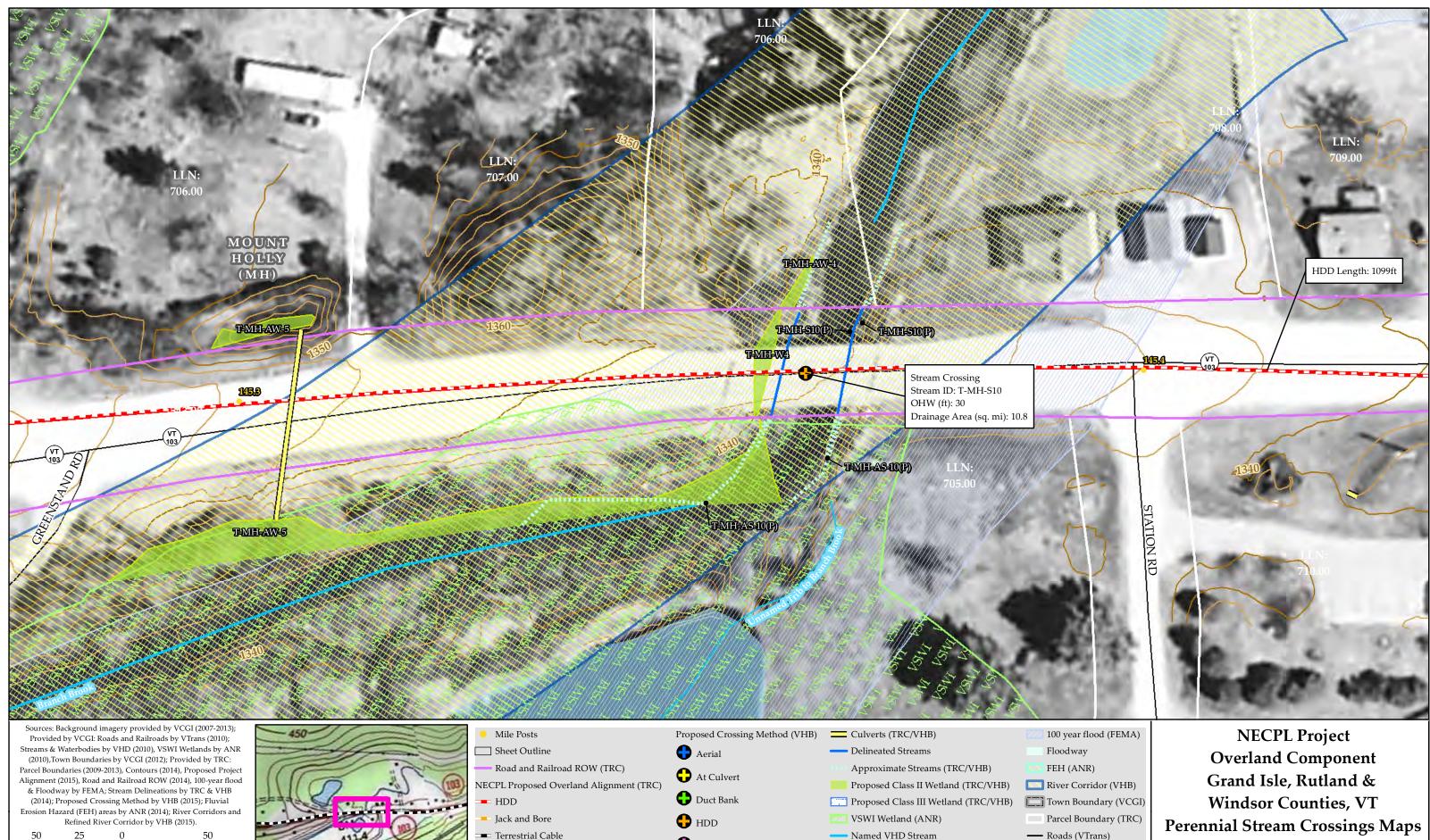




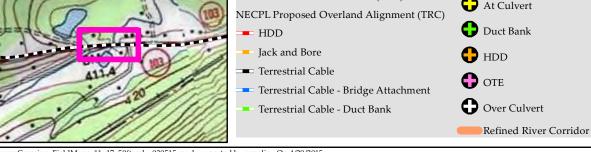
100 year flood (FEMA)
Floodway
FEH (ANR)
River Corridor (VHB)
Town Boundary (VCGI)
Parcel Boundary (TRC)
Roads (VTrans)
Railroads (VTrans)
10' Contour (TRC)
2' Contour (TRC)

NECPL Project Overland Component Grand Isle, Rutland & Windsor Counties, VT Perennial Stream Crossings Maps Sheet Number 41 of 52 March 6, 2015 Updated: April 29, 2015







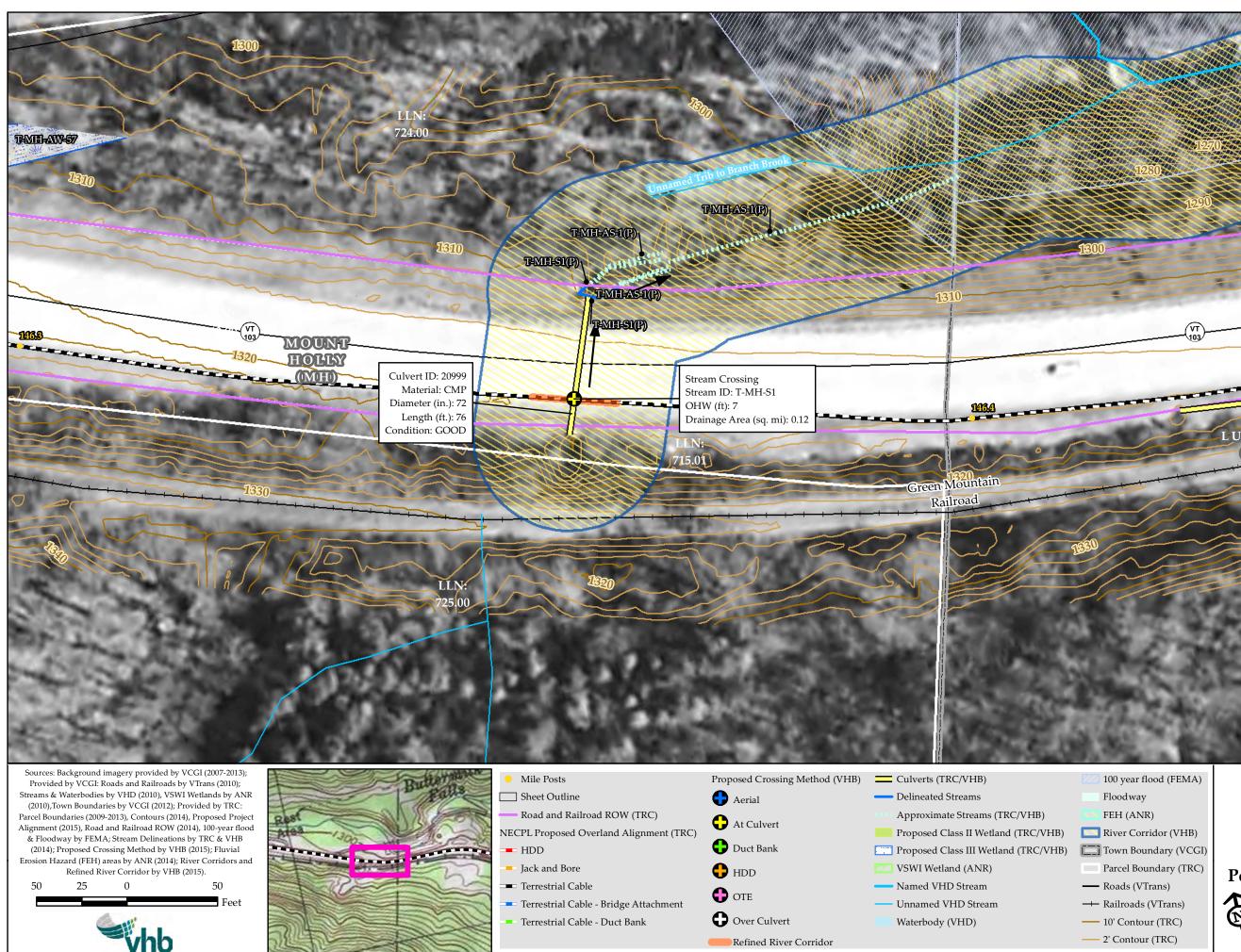


- Roads (VTrans) - 10' Contour (TRC) - 2' Contour (TRC)

Unnamed VHD Stream

Waterbody (VHD)

Perennial Stream Crossings Maps Sheet Number 43 of 52 6 March 6, 2015 Updated: April 29, 2015

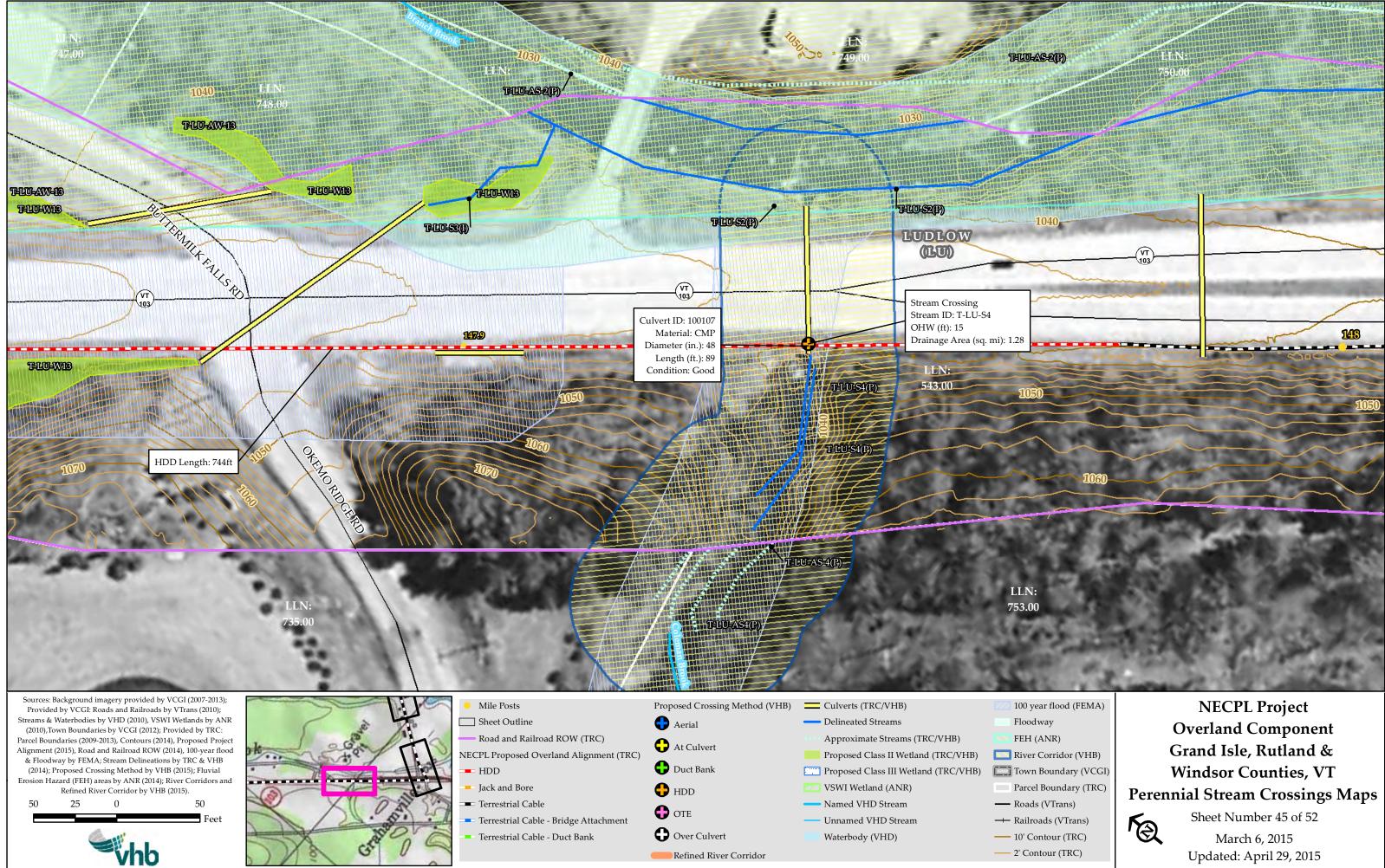


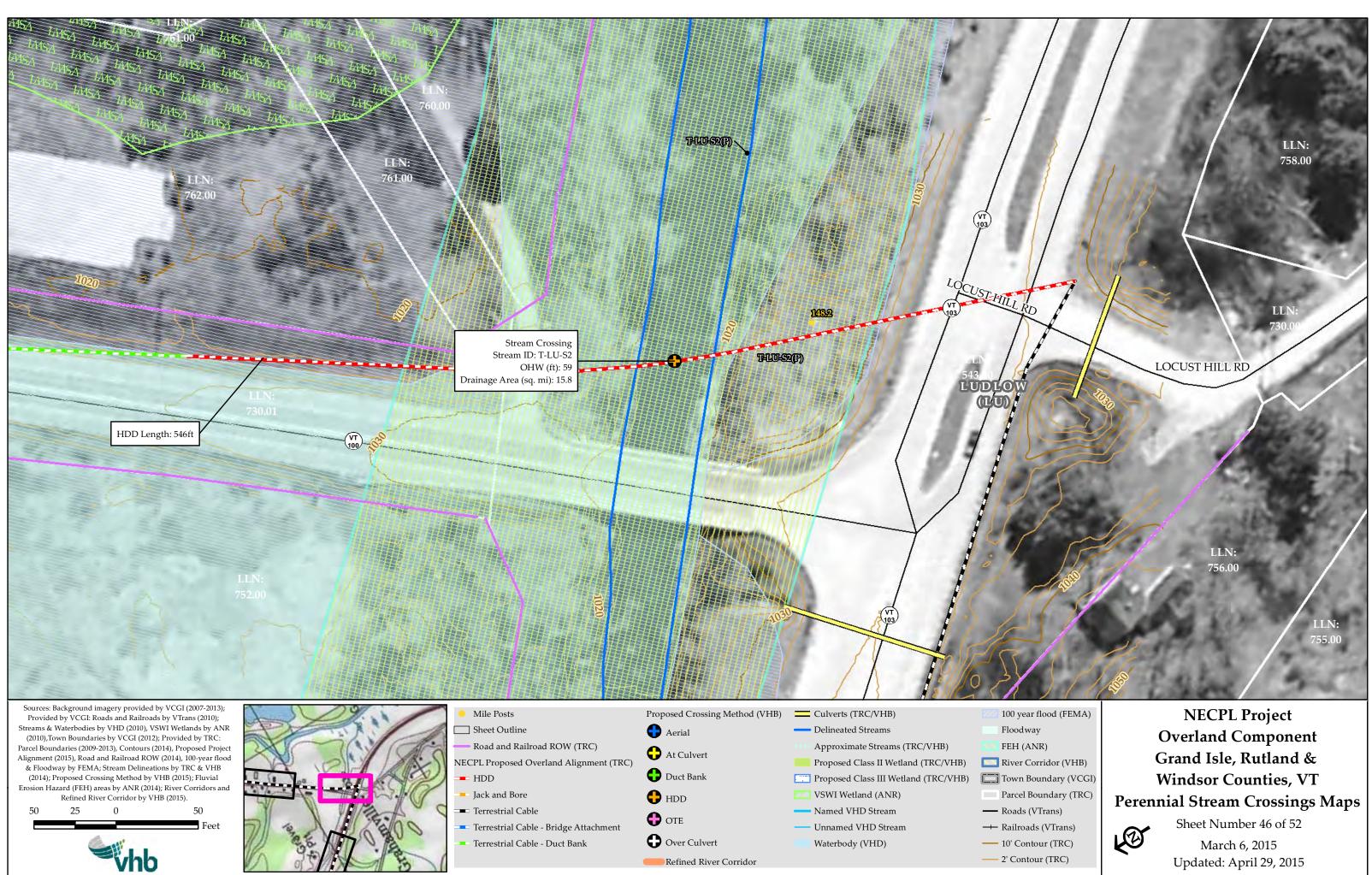
100 year flood (FEMA) Floodway FEH (ANR) River Corridor (VHB) Town Boundary (VCGI) Parcel Boundary (TRC) - Roads (VTrans) - 10' Contour (TRC) - 2' Contour (TRC)

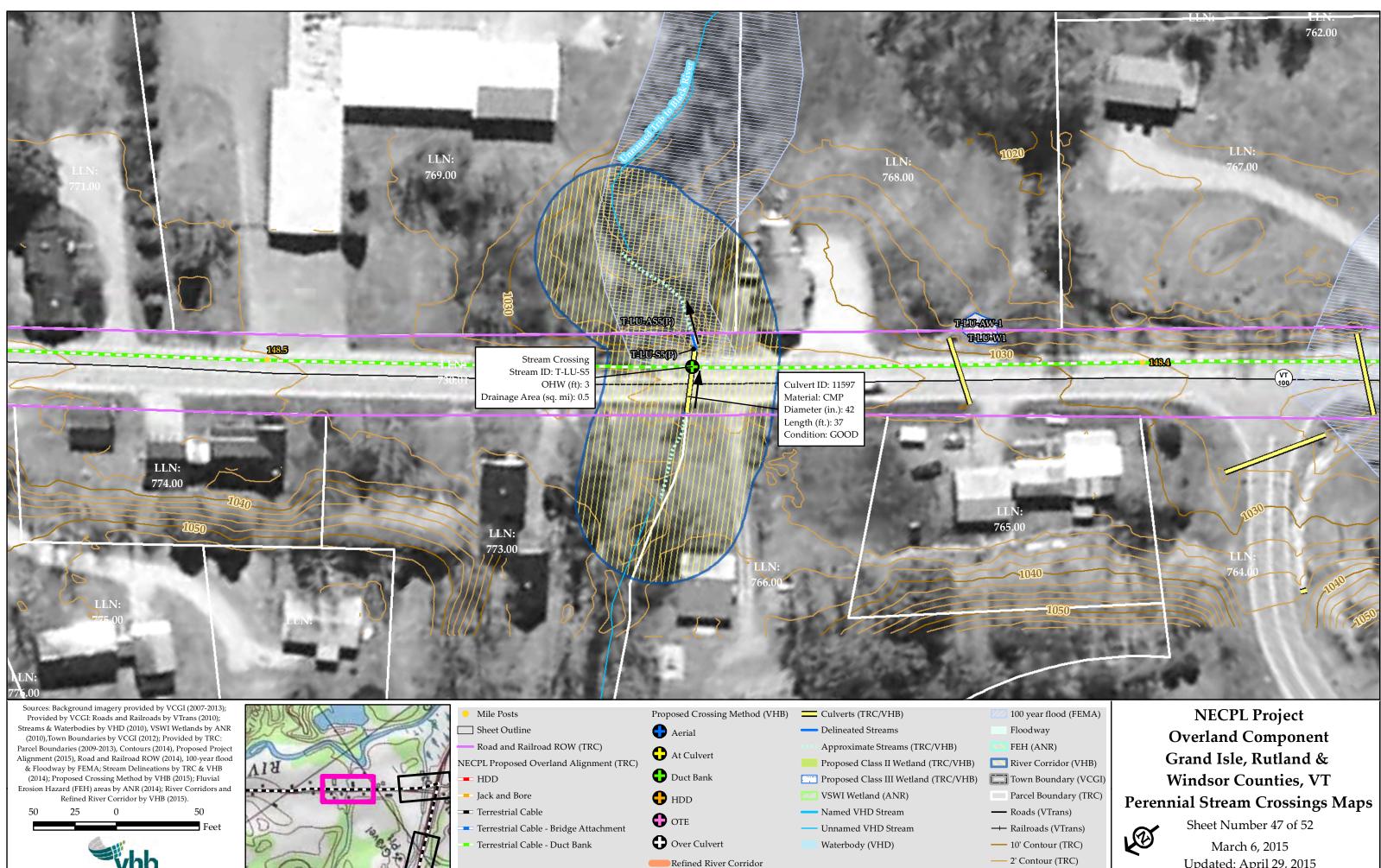
NECPL Project Overland Component Grand Isle, Rutland & Windsor Counties, VT **Perennial Stream Crossings Maps** Sheet Number 44 of 52 ð March 6, 2015 Updated: April 29, 2015

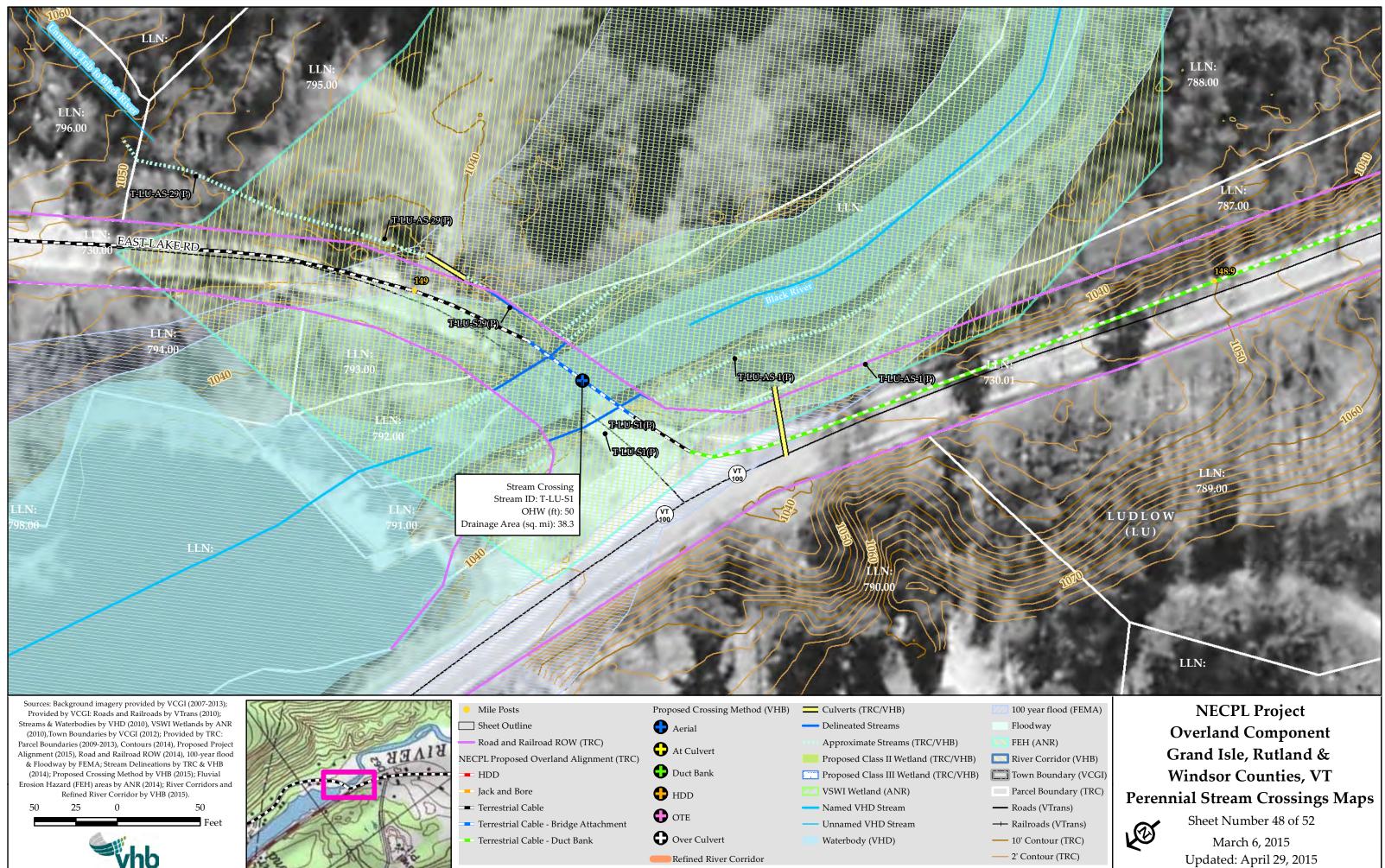
CARGE CARGE CARGE

UDLOV

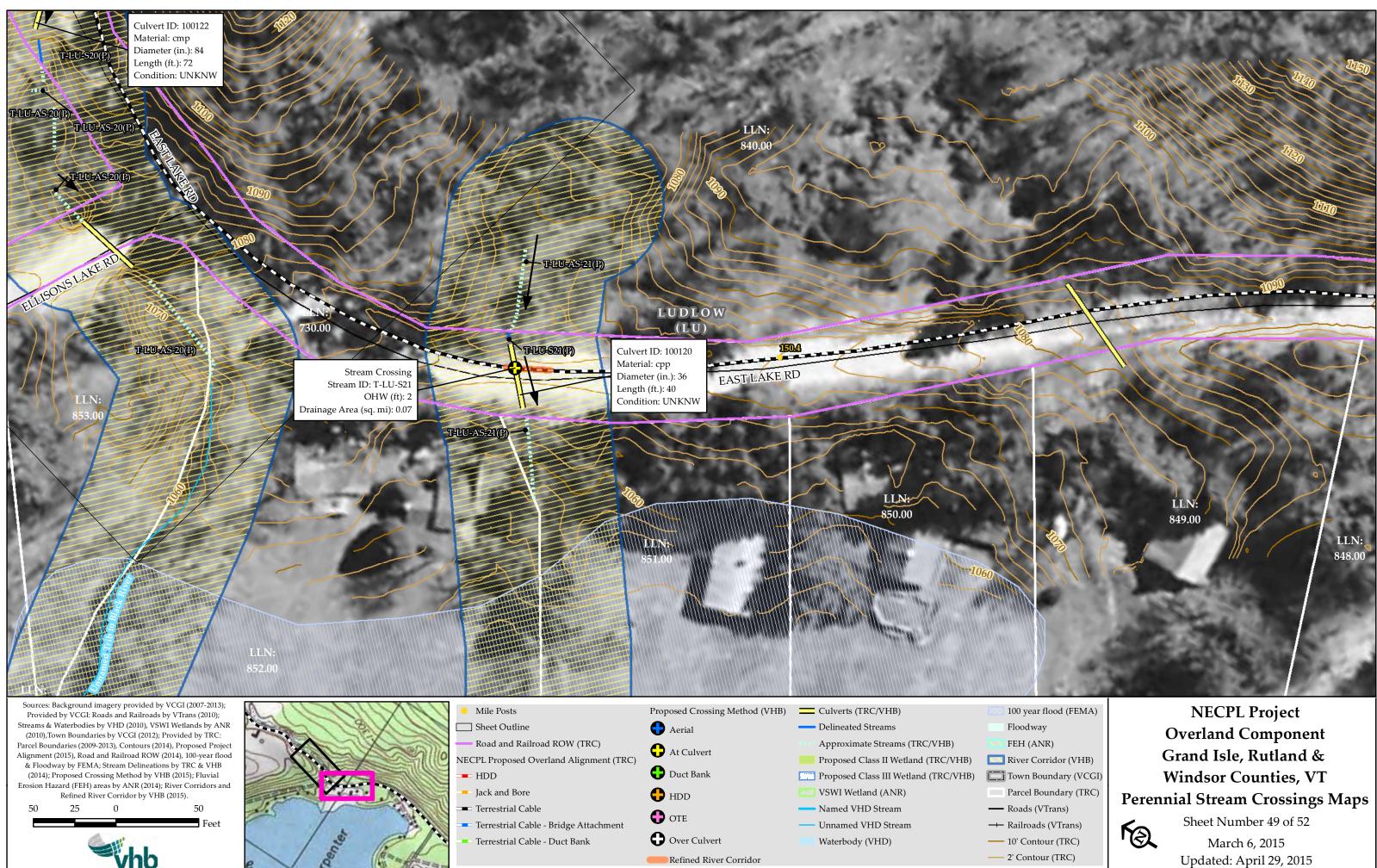


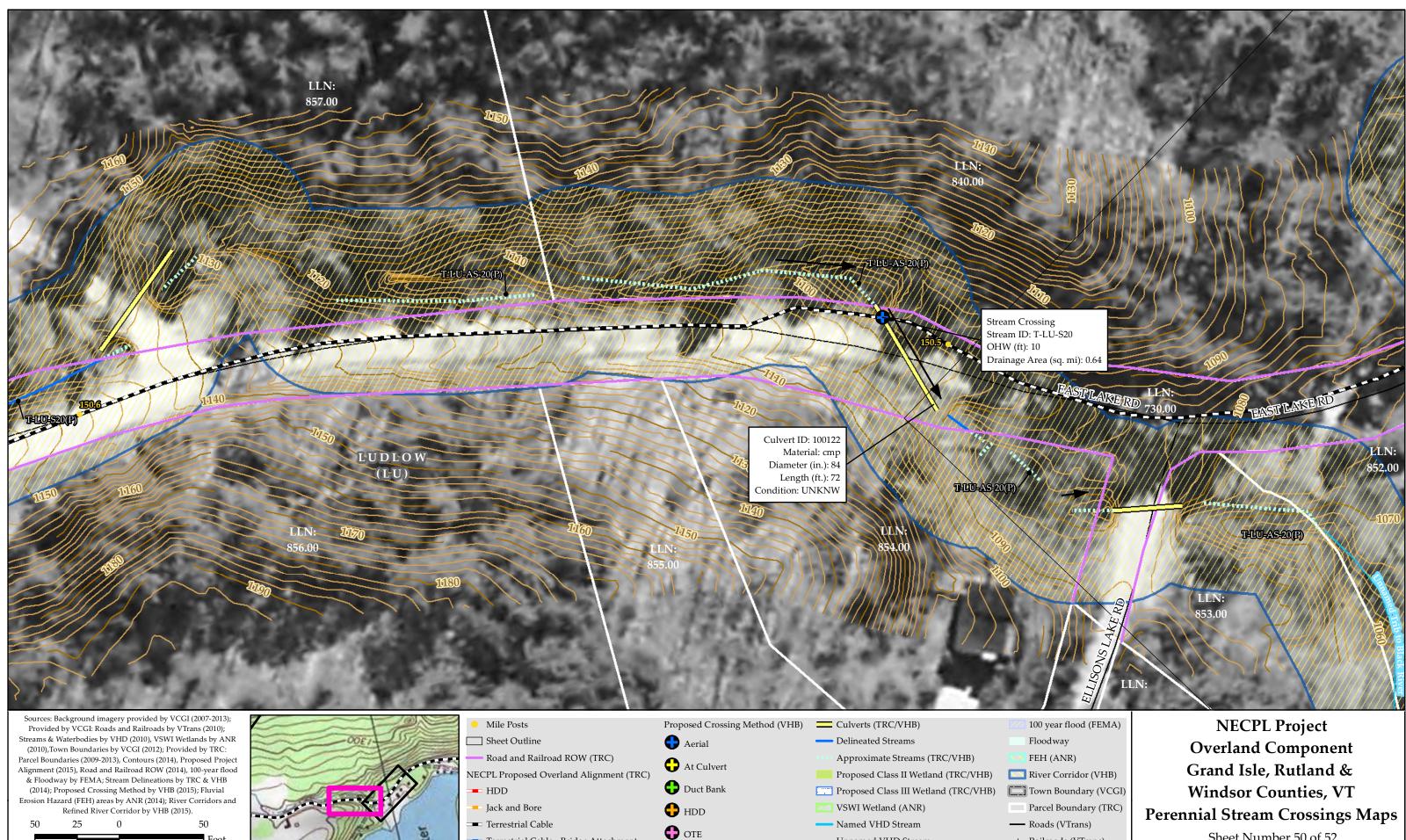






\\VTNFDATA\projects\57666.00 NE Clean Power Link\GIS\Project\SAP\StreamCrossing_FieldMaps_11x17_50ftscale_030515.mxd exported by:acoplin On 4/29/2015





Over Culvert

Refined River Corridor

Terrestrial Cable - Bridge Attachment

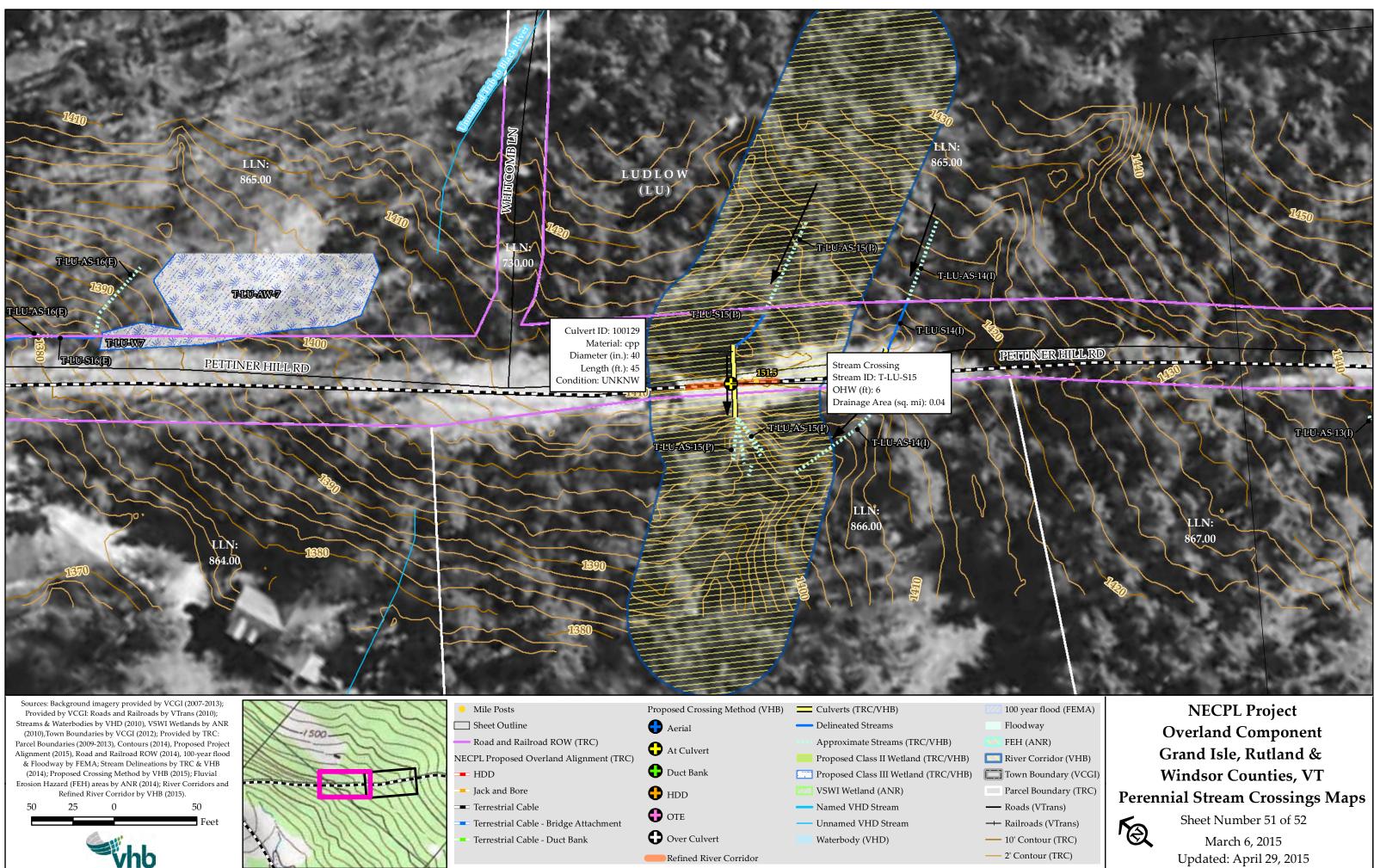
Terrestrial Cable - Duct Bank

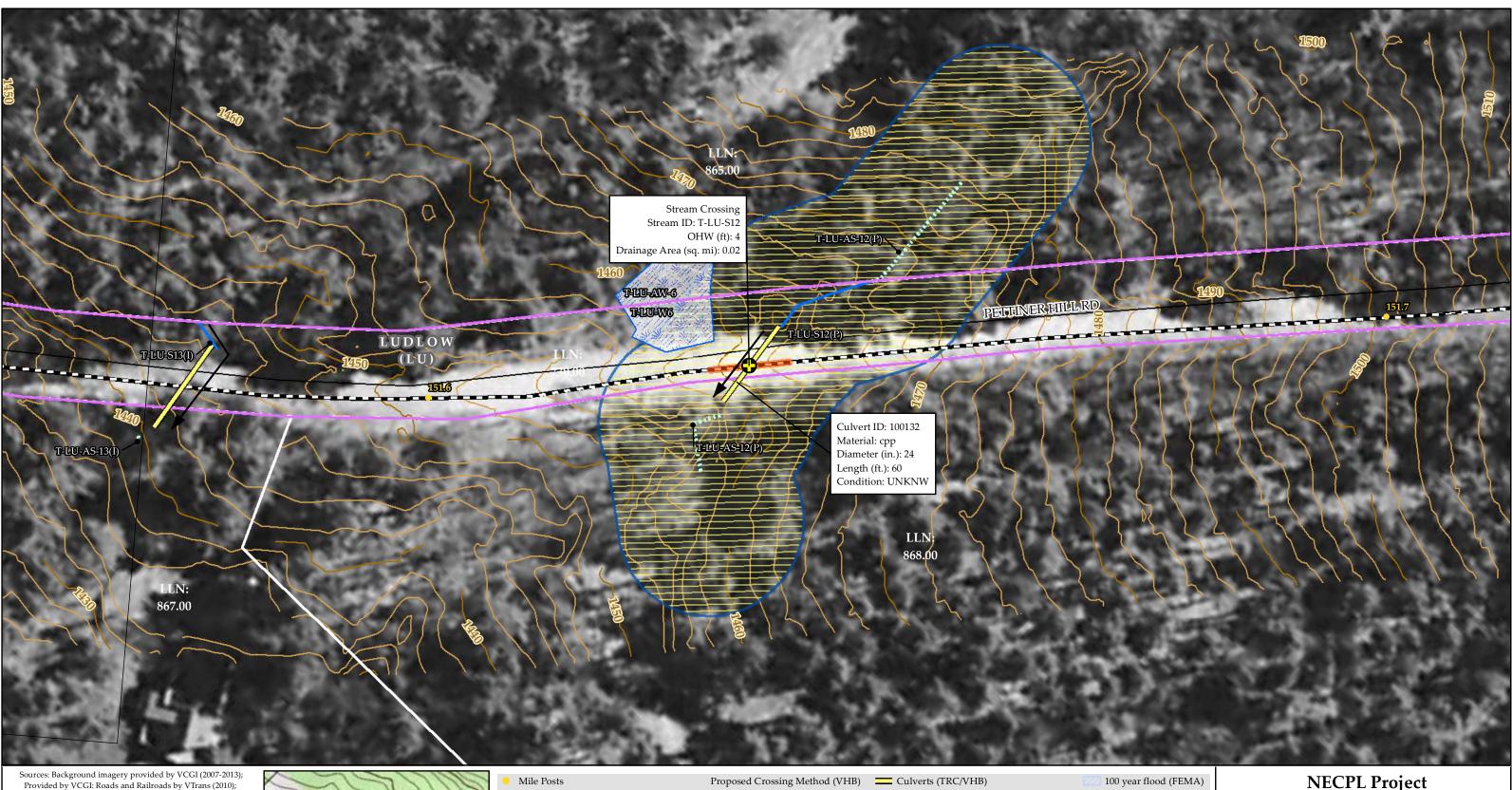
- 10' Contour (TRC) - 2' Contour (TRC)

Unnamed VHD Stream

Waterbody (VHD)

Sheet Number 50 of 52 60 March 6, 2015





Aerial

At Culvert


Duct Bank

Over Culvert

Refined River Corridor

HDD

OTE OTE



500.

224

Sheet Outline

Jack and Bore

Terrestrial Cable

HDD

Road and Railroad ROW (TRC)

NECPL Proposed Overland Alignment (TRC)

💶 Terrestrial Cable - Bridge Attachment

Terrestrial Cable - Duct Bank

Streams & Waterbodies by VHD (2010), VSWI Wetlands by ANR

(2010), Town Boundaries by VCGI (2012); Provided by TRC:

Parcel Boundaries (2009-2013), Contours (2014), Proposed Project

Alignment (2015), Road and Railroad ROW (2014), 100-year flood

& Floodway by FEMA; Stream Delineations by TRC & VHB

(2014); Proposed Crossing Method by VHB (2015); Fluvial

Erosion Hazard (FEH) areas by ANR (2014); River Corridors and

Refined River Corridor by VHB (2015).

50

100 year flood (FEMA)
Floodway
FEH (ANR)
River Corridor (VHB)
Town Boundary (VCGI)
Parcel Boundary (TRC)
Roads (VTrans)
Railroads (VTrans)
10' Contour (TRC)
2' Contour (TRC)

- Delineated Streams

VSWI Wetland (ANR)

— Named VHD Stream

Waterbody (VHD)

Unnamed VHD Stream

Approximate Streams (TRC/VHB)

Proposed Class III Wetland (TRC/VHB)

Proposed Class II Wetland (TRC/VHB)

NECPL Project Overland Component Grand Isle, Rutland & Windsor Counties, VT Perennial Stream Crossings Maps Sheet Number 52 of 52 March 6, 2015